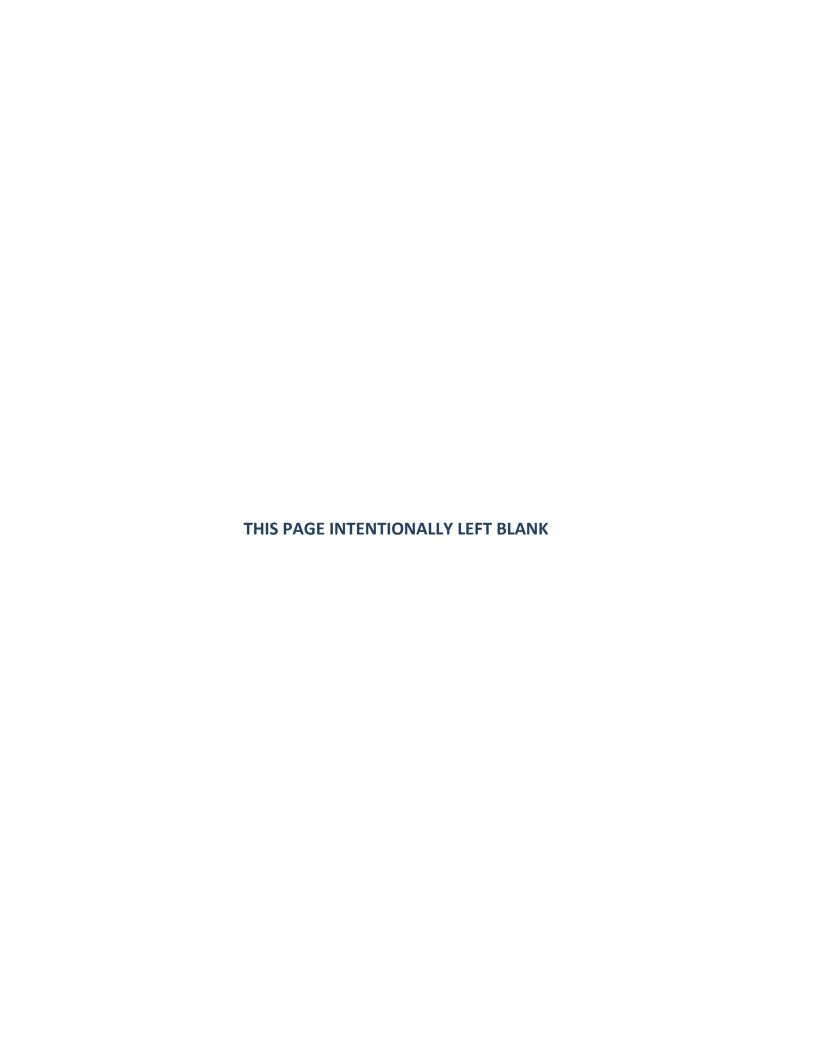
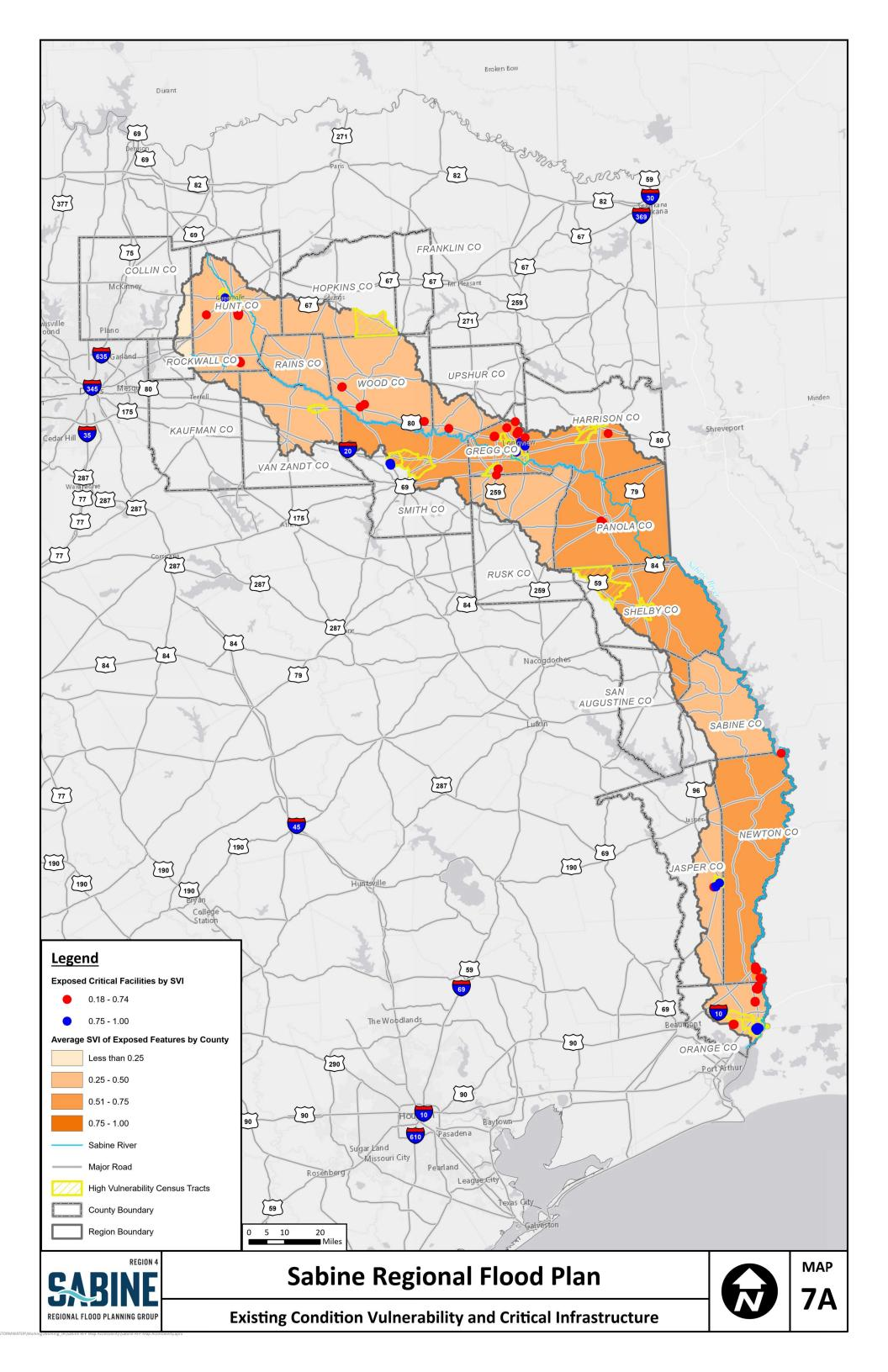
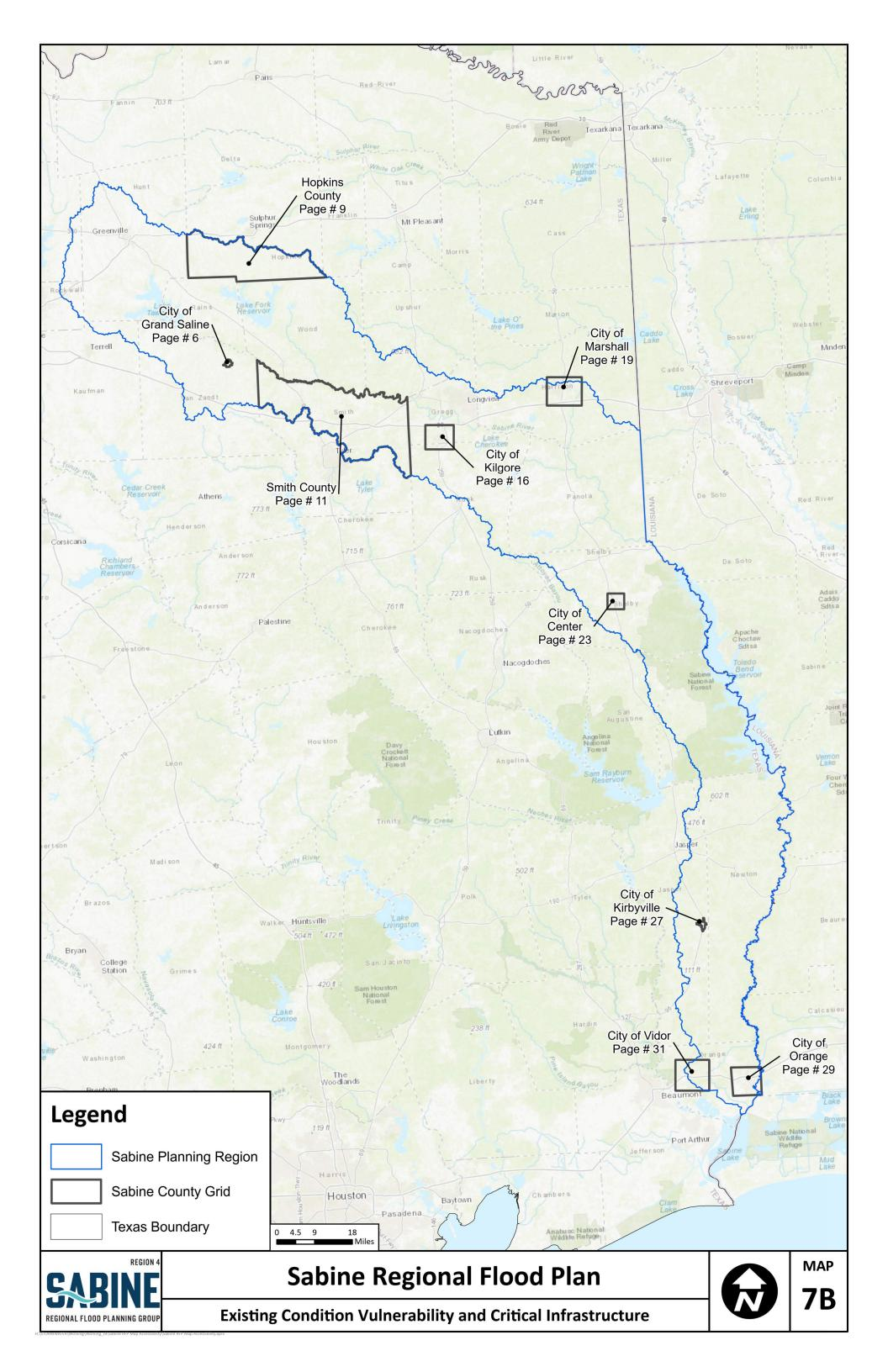
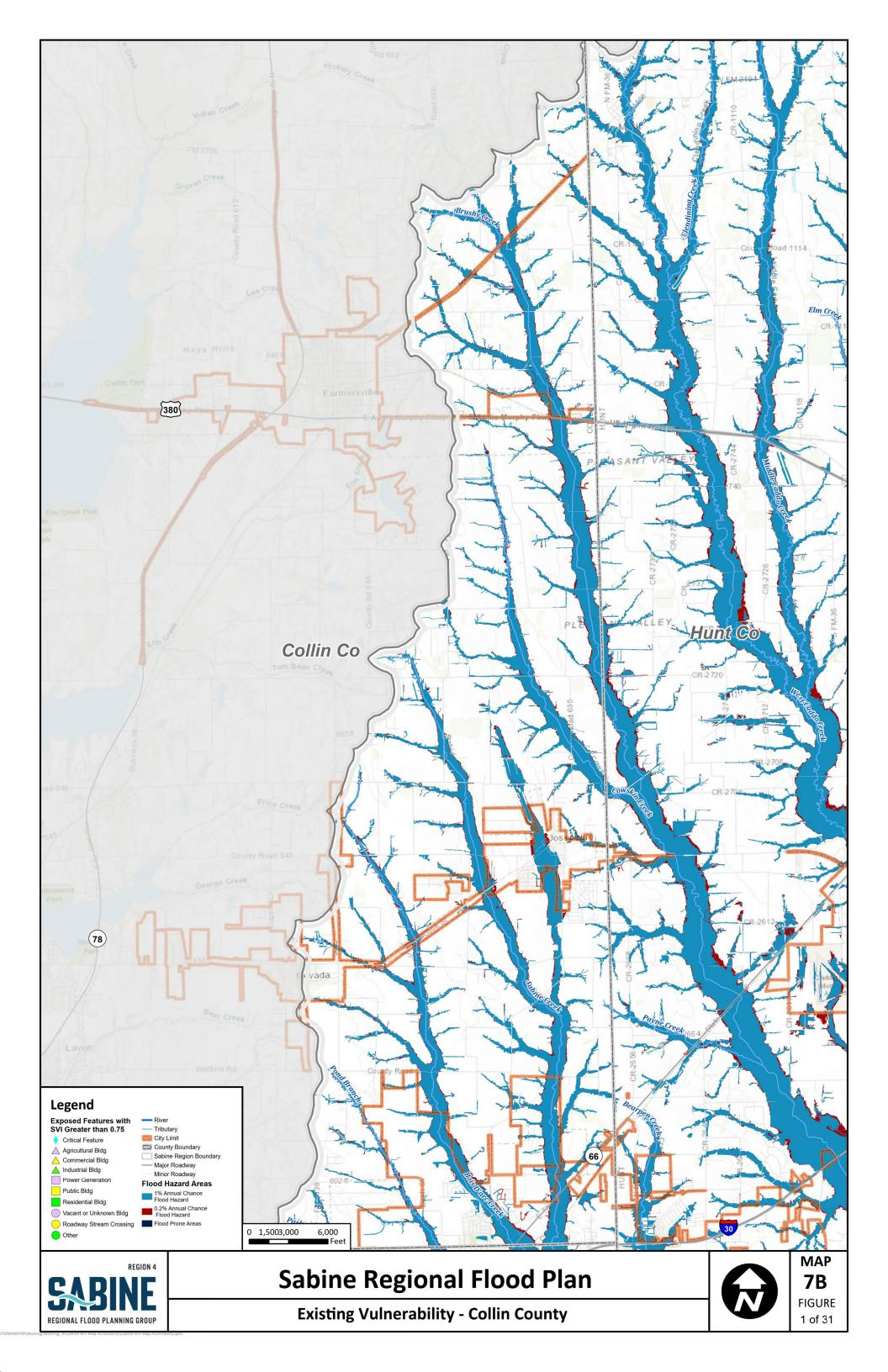
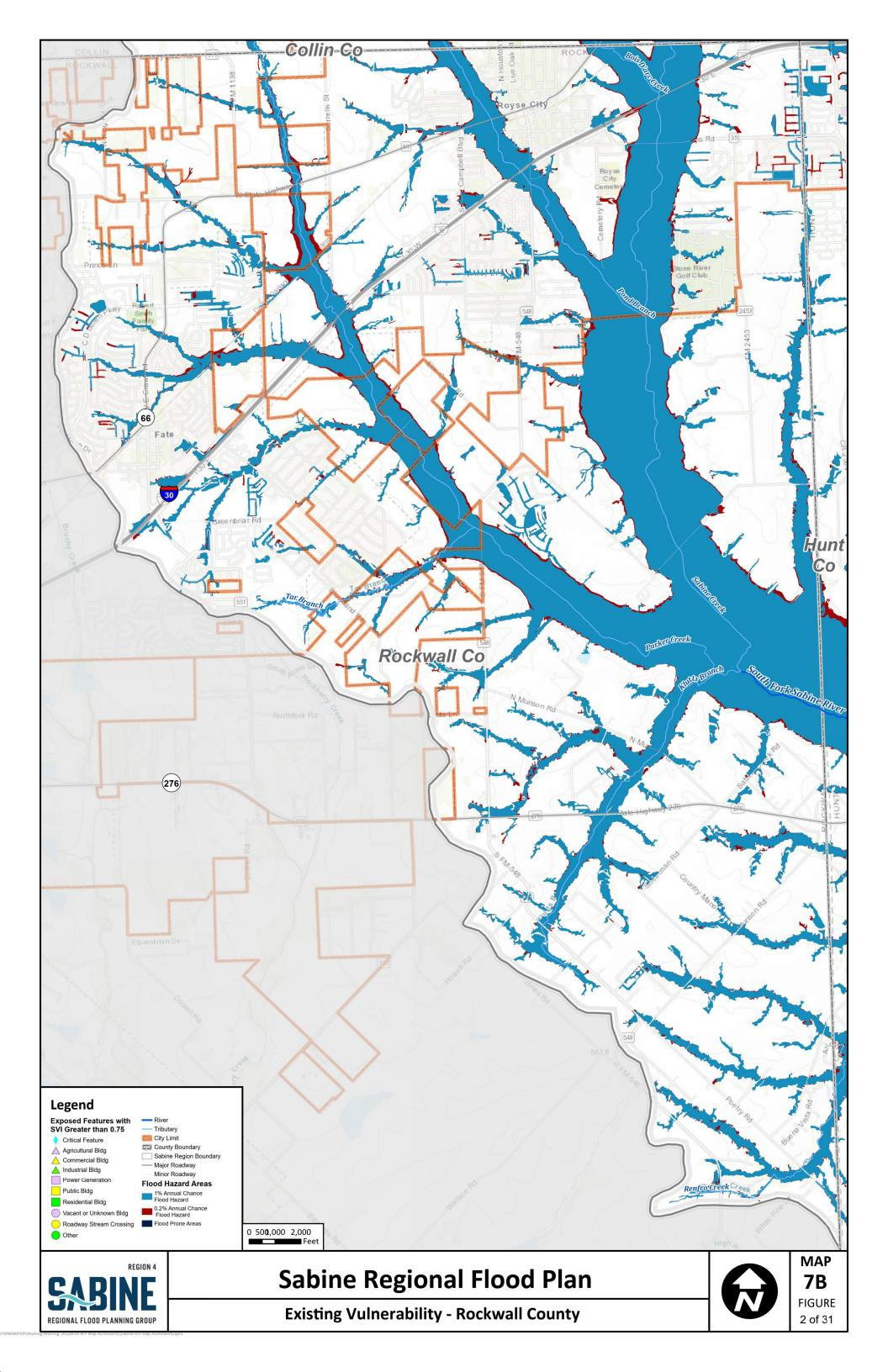
APPENDIX 2-A SUPPORTING MAPS FOR CHAPTER 2

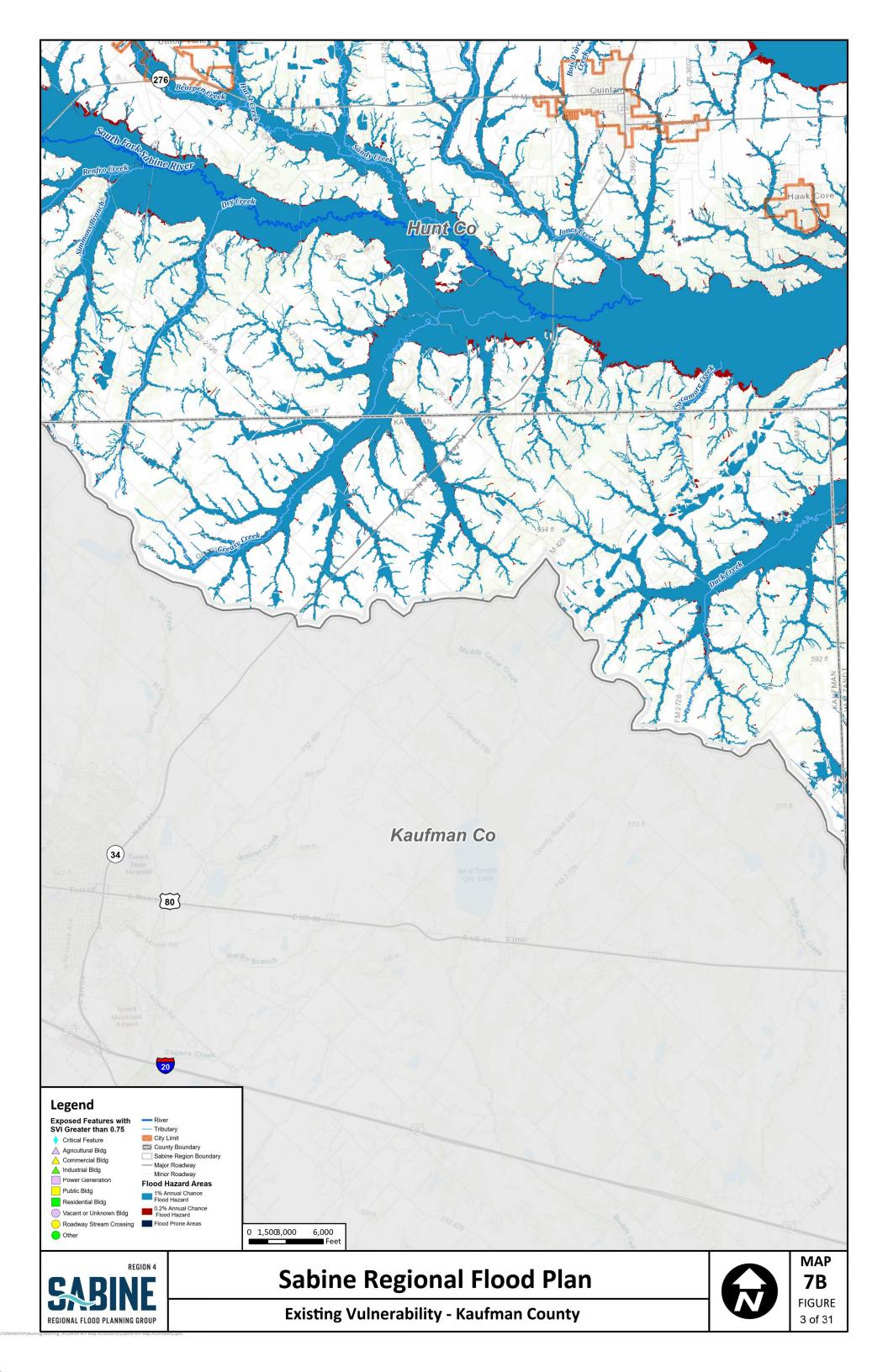


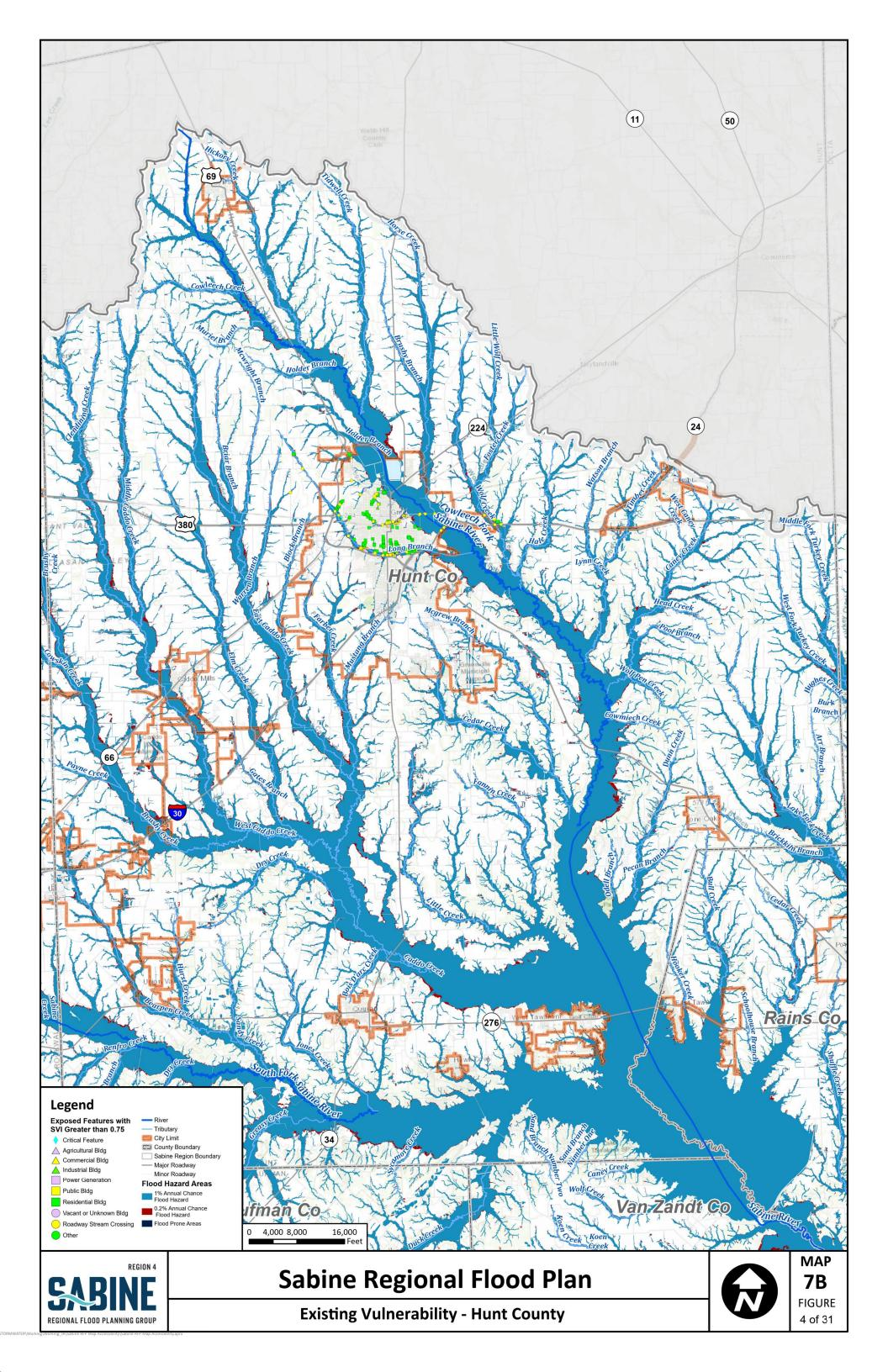


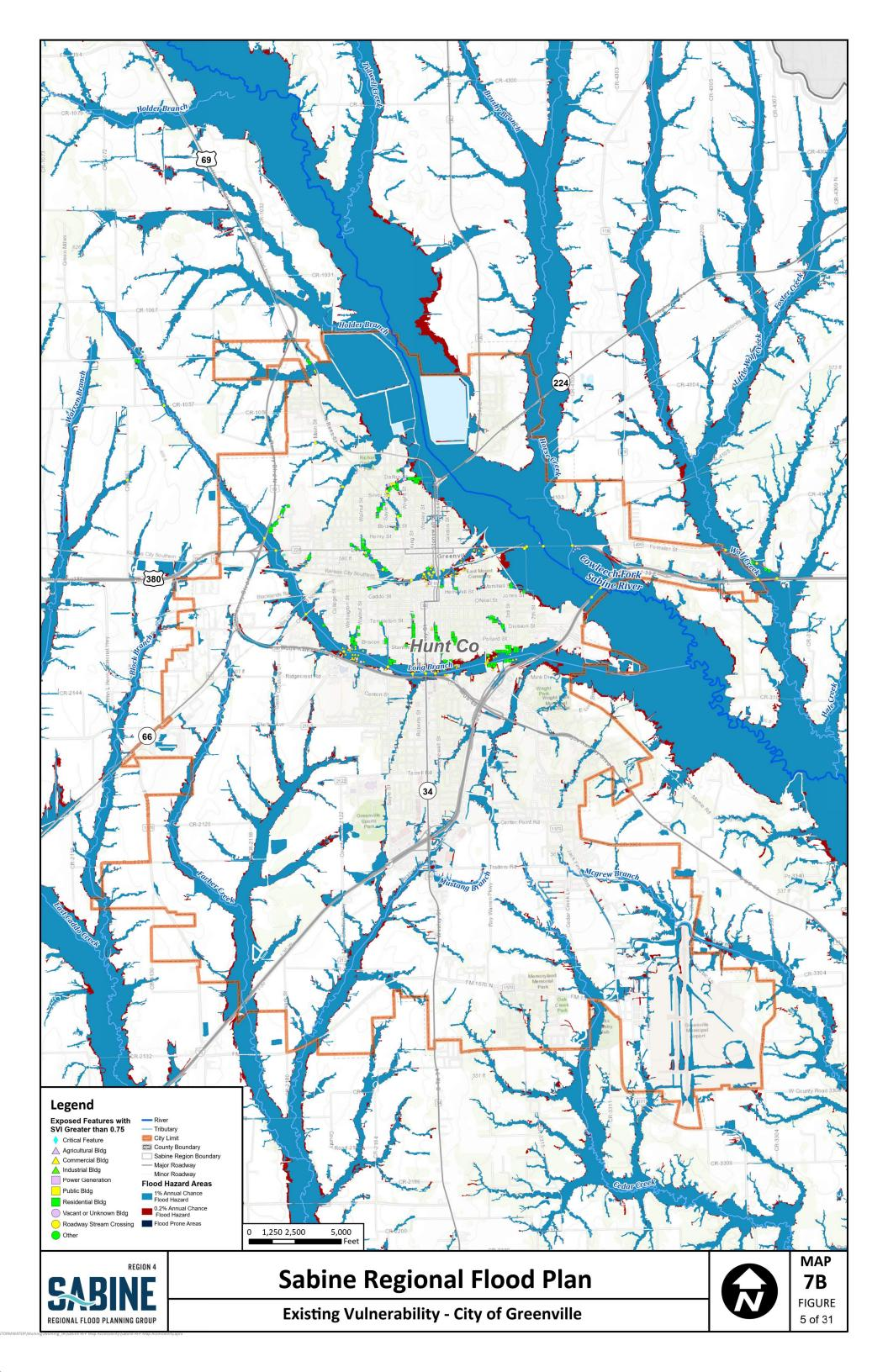


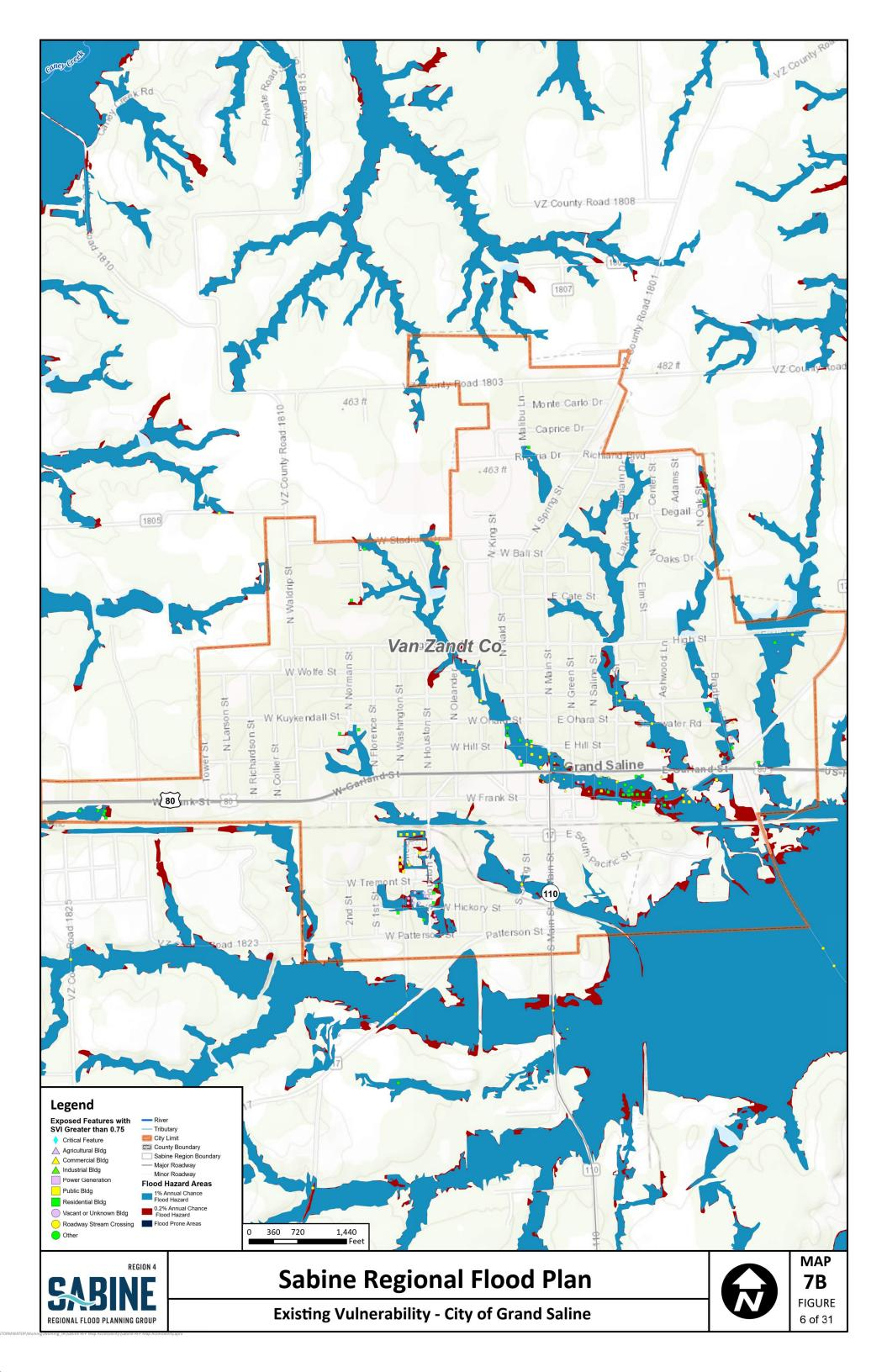


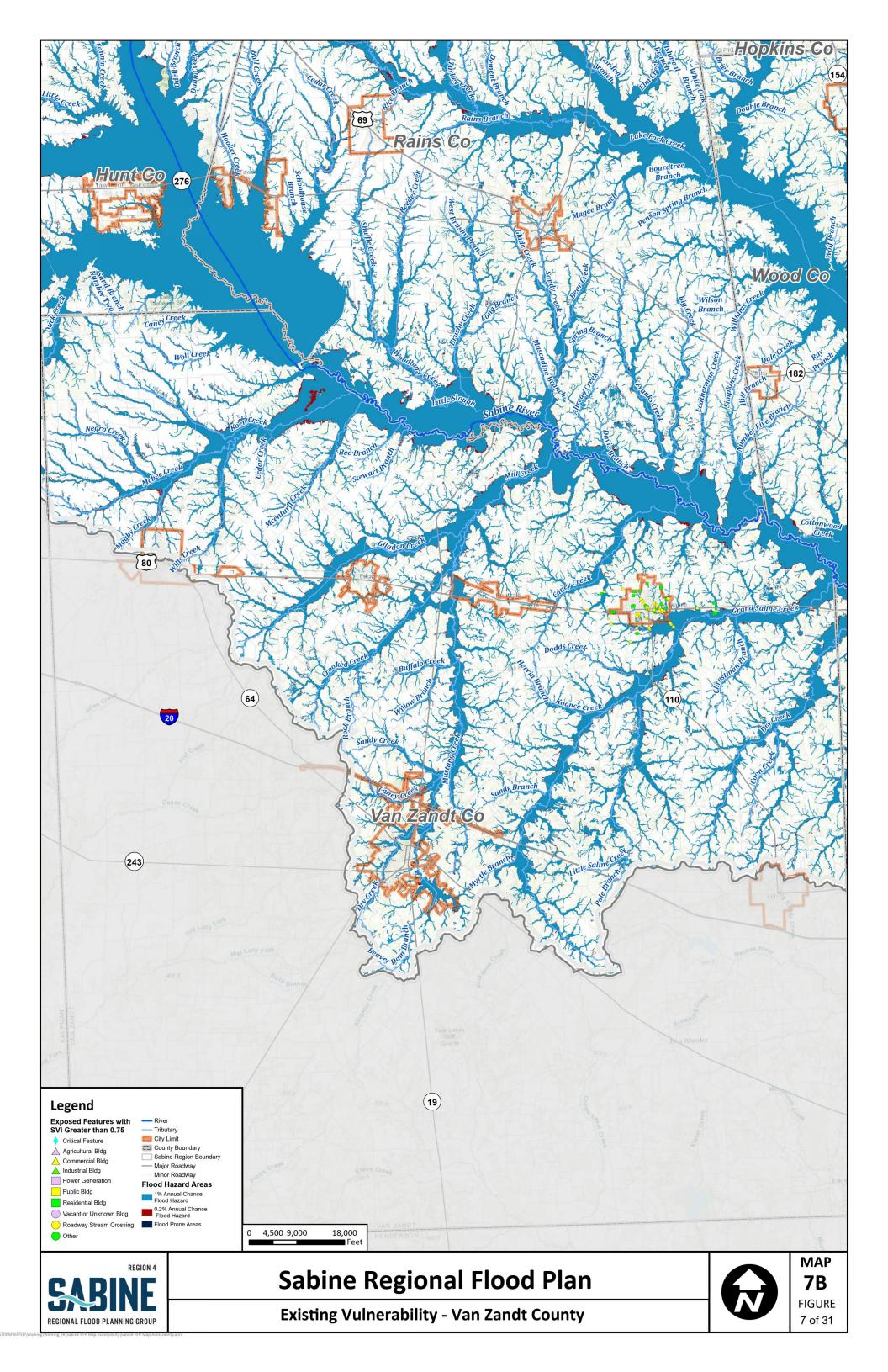


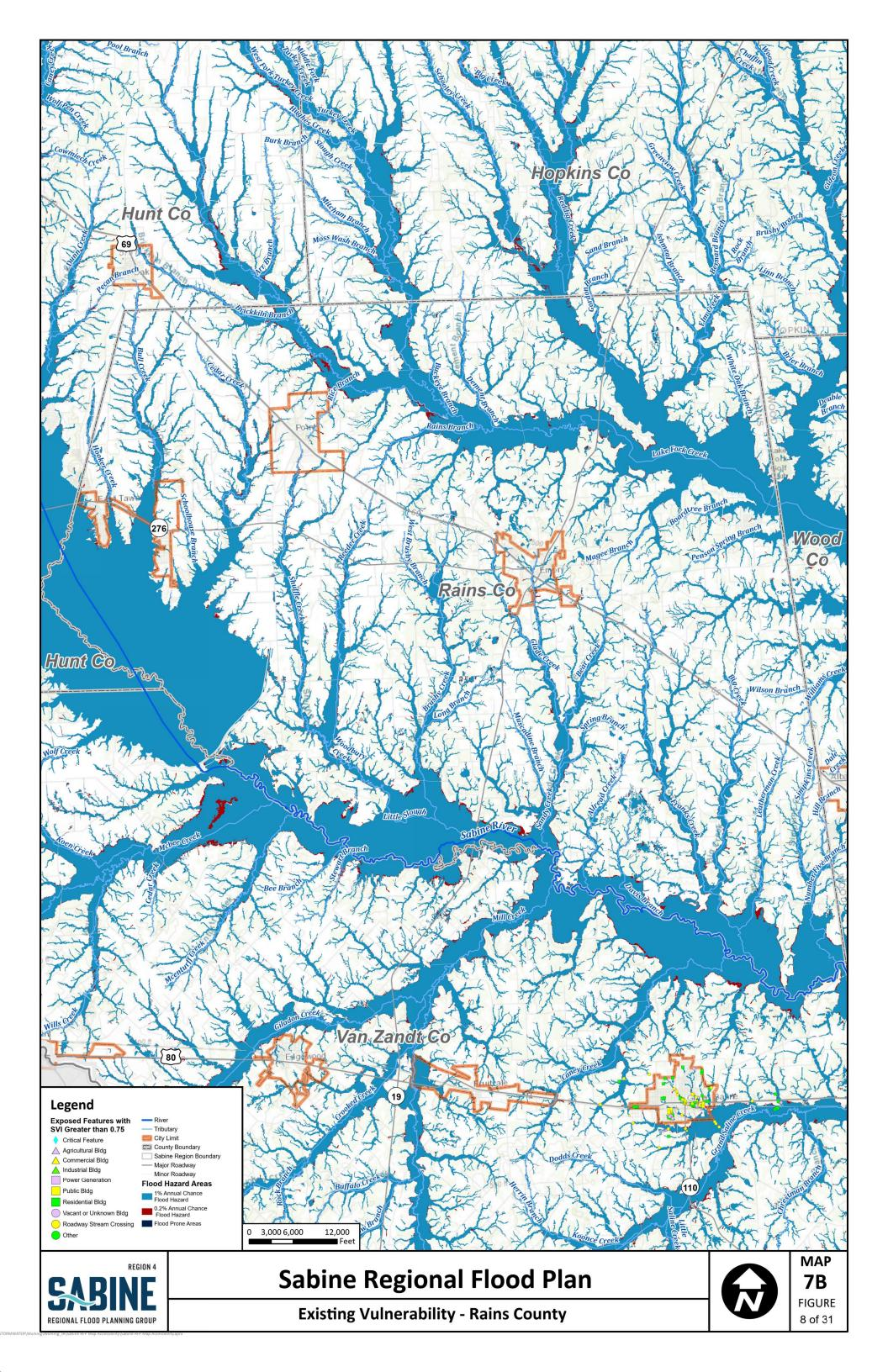


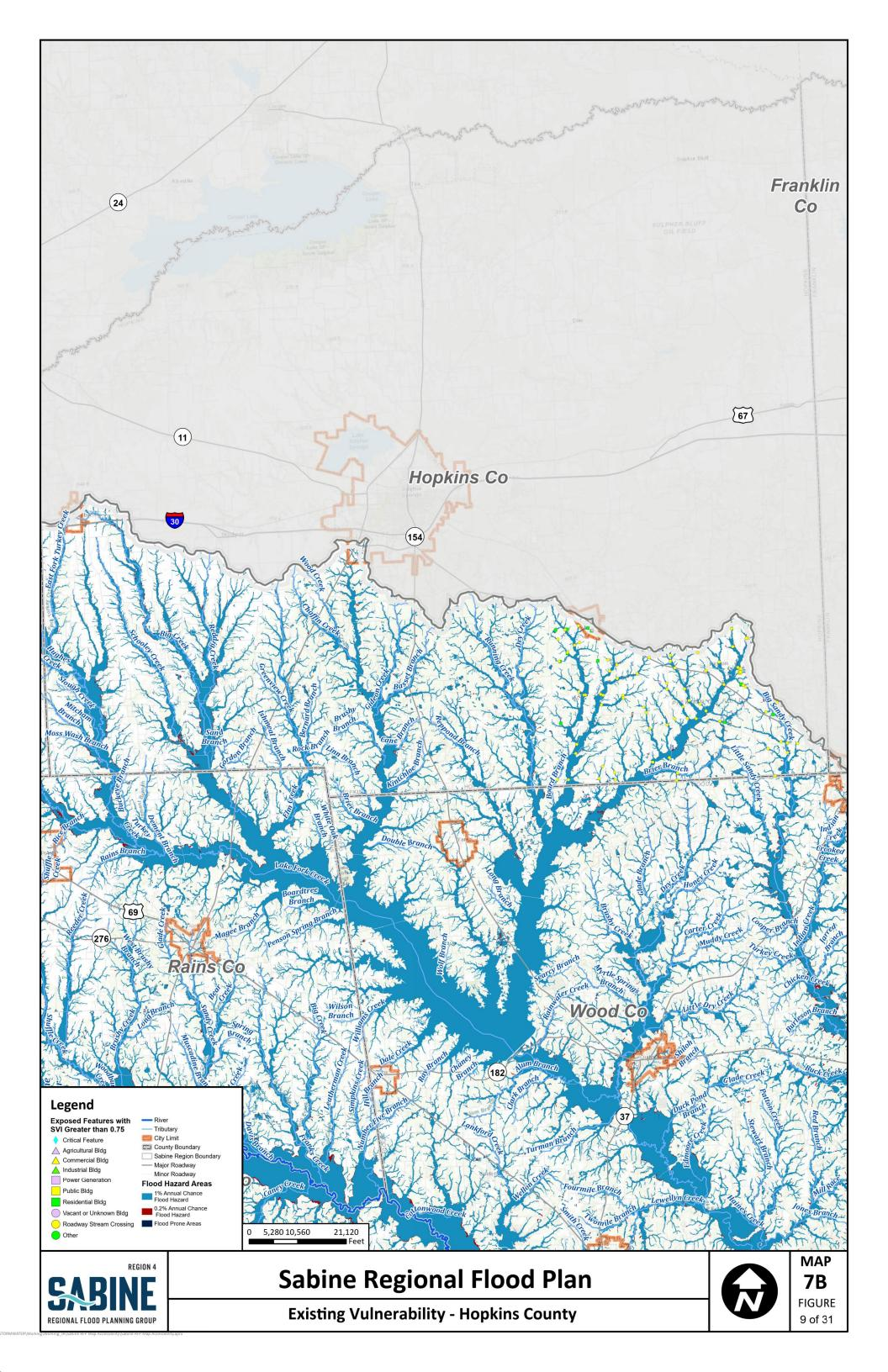


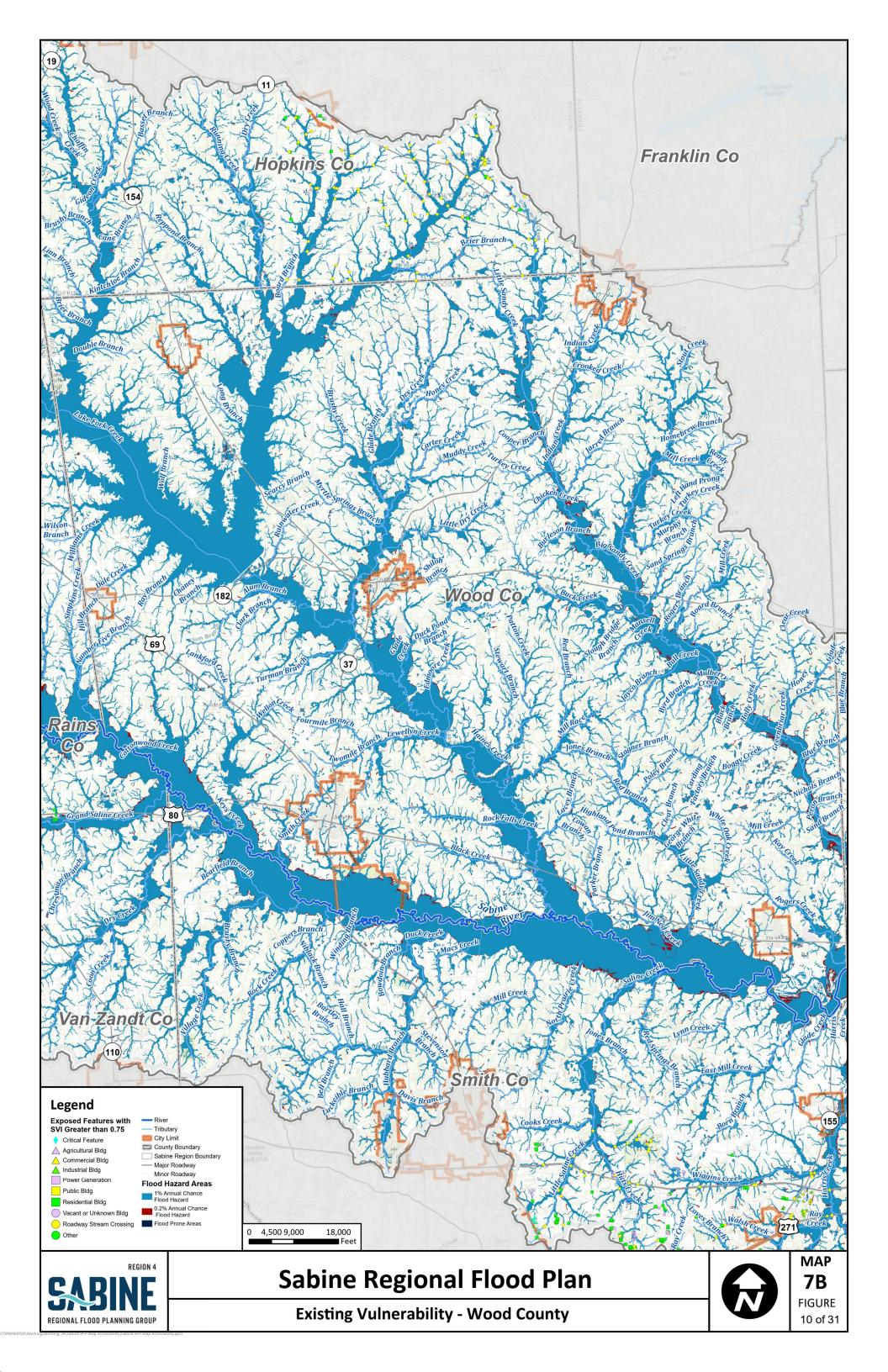


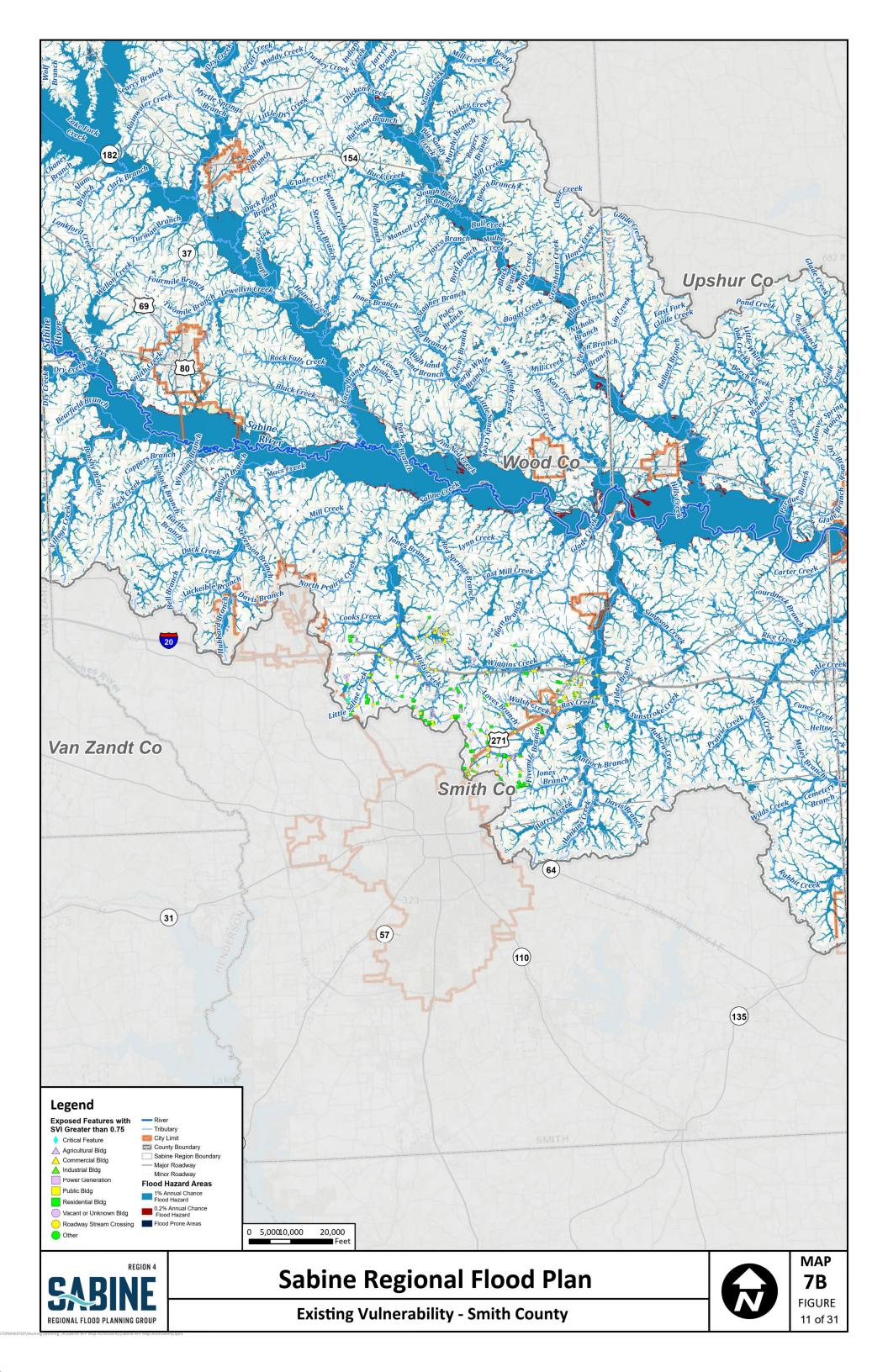


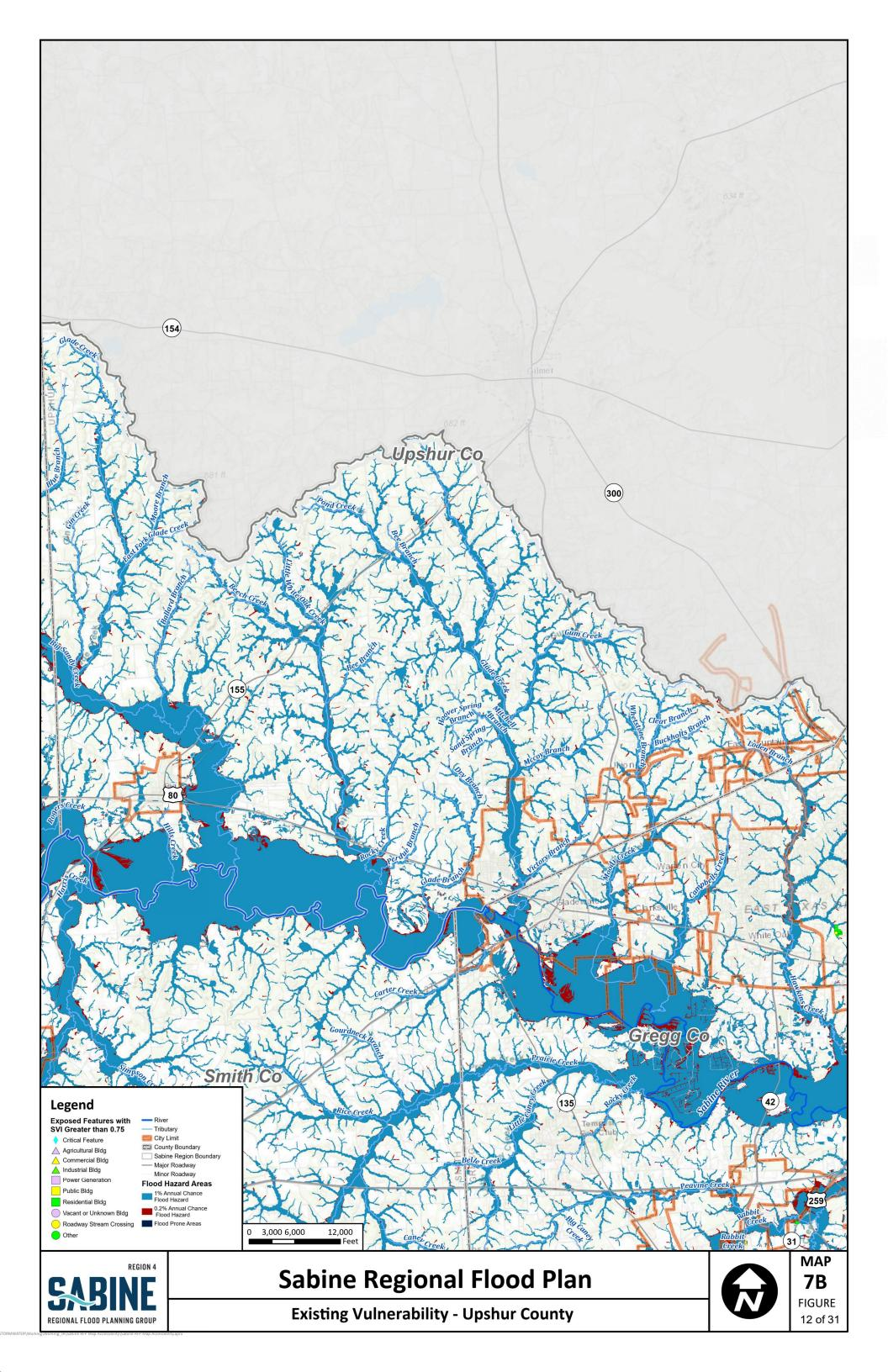


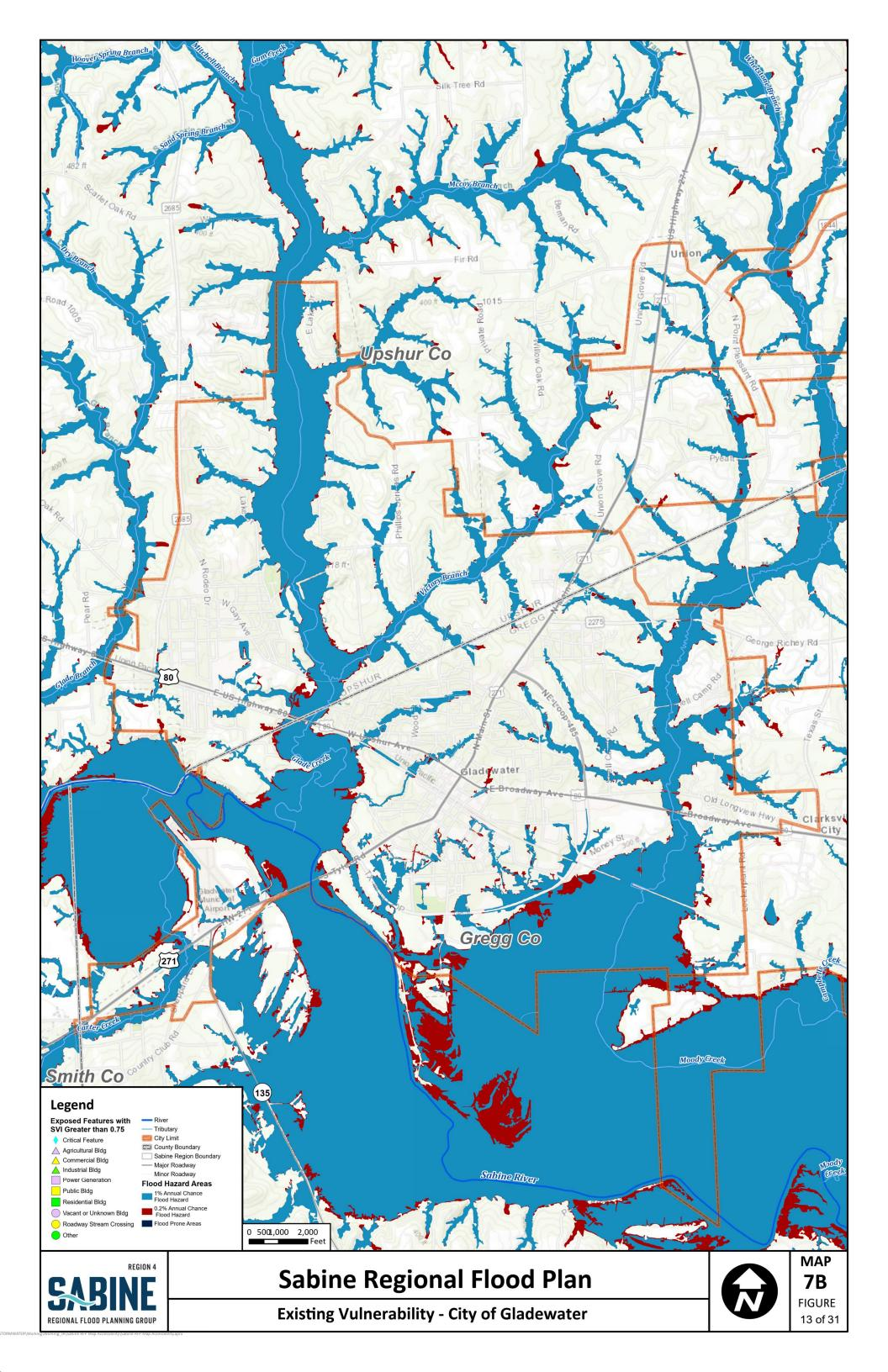


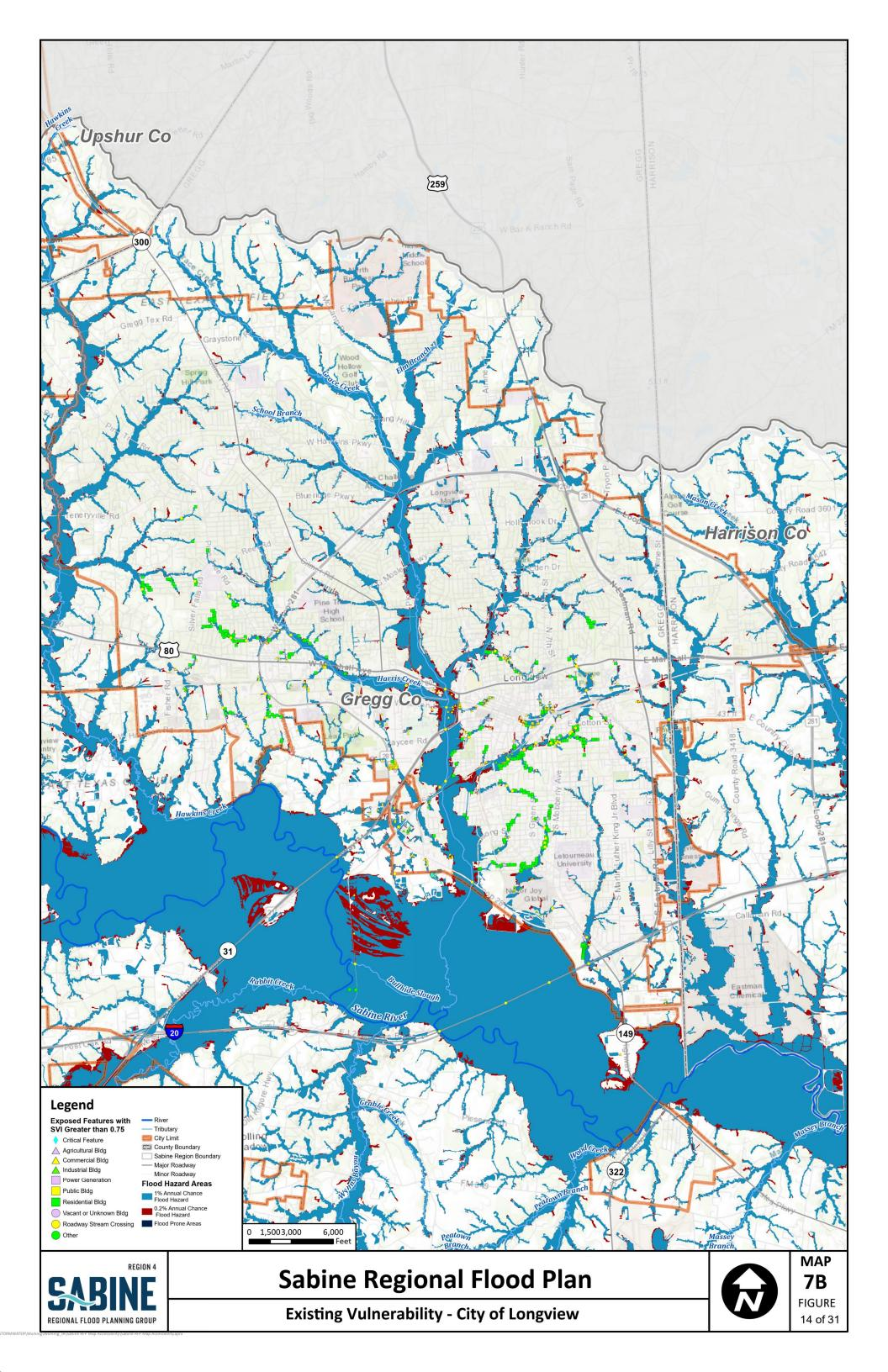


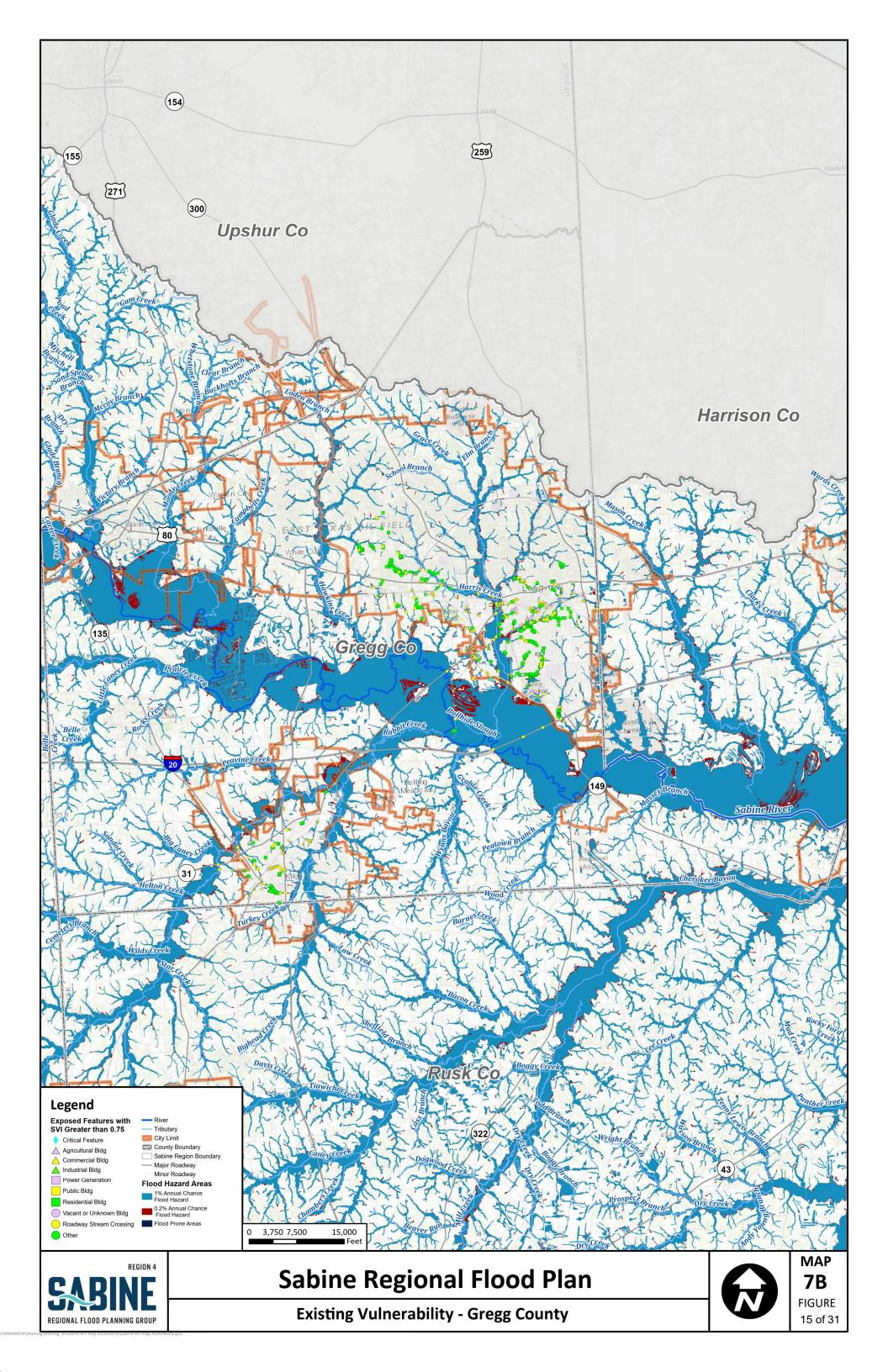


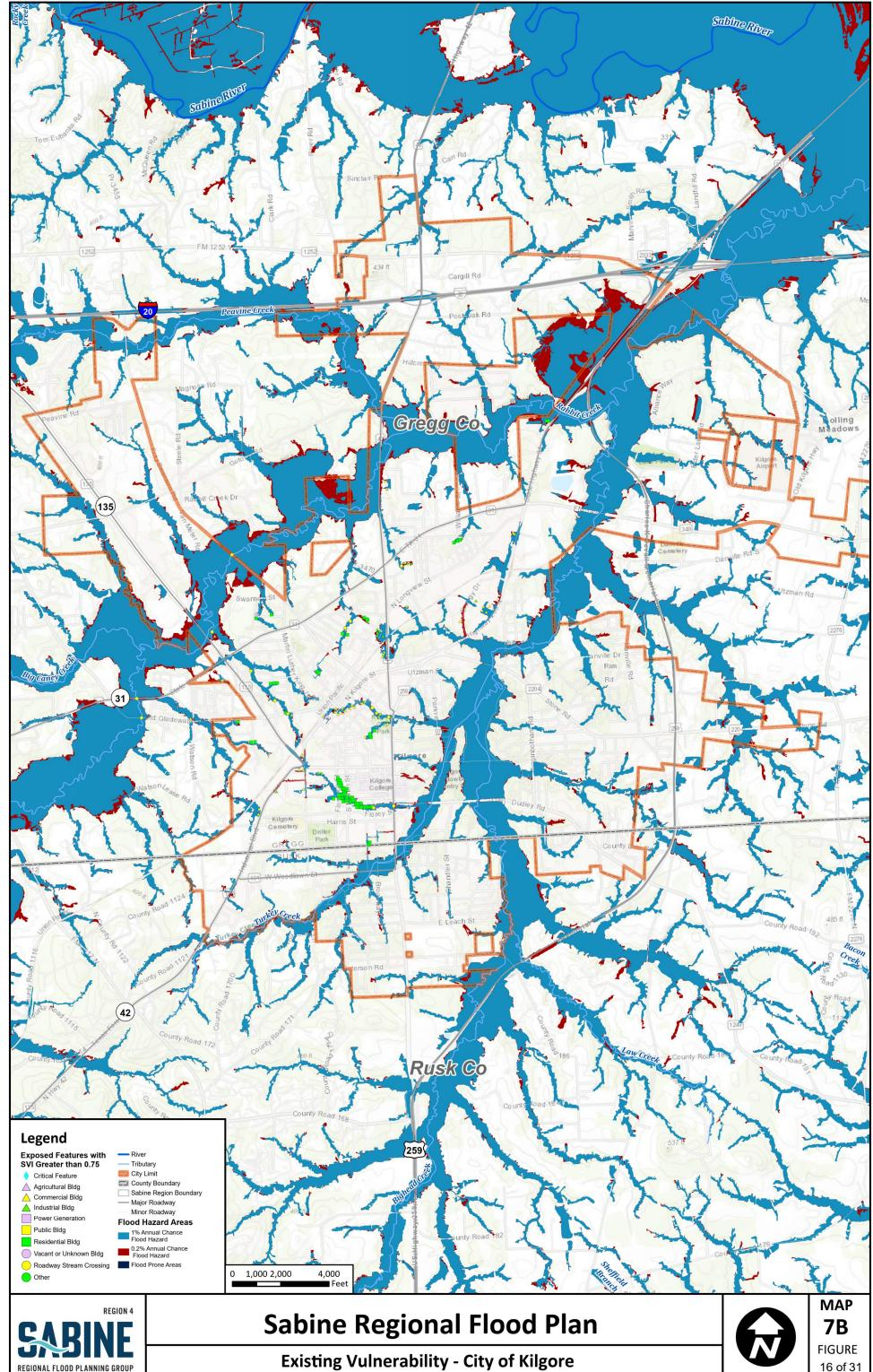








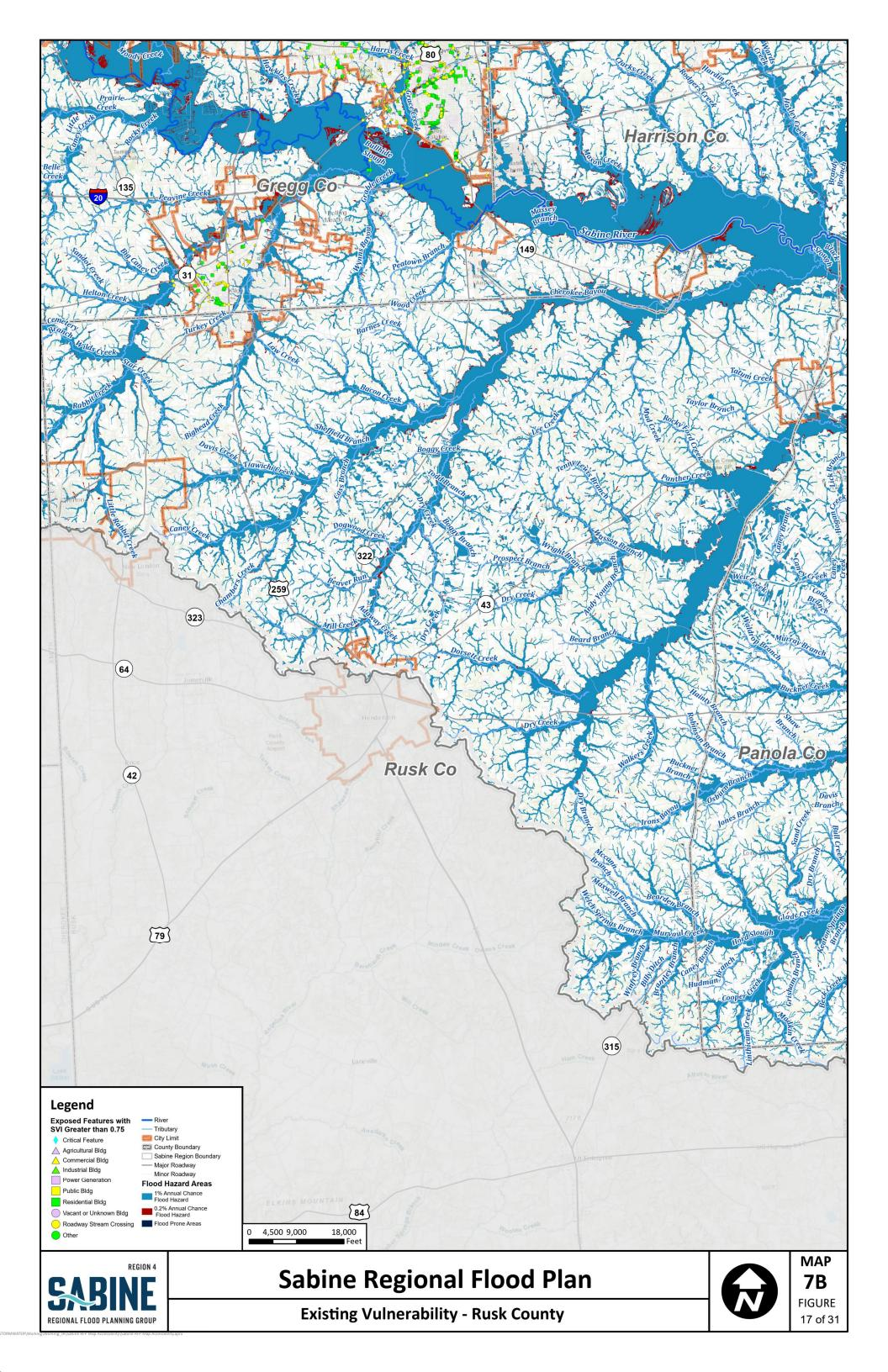


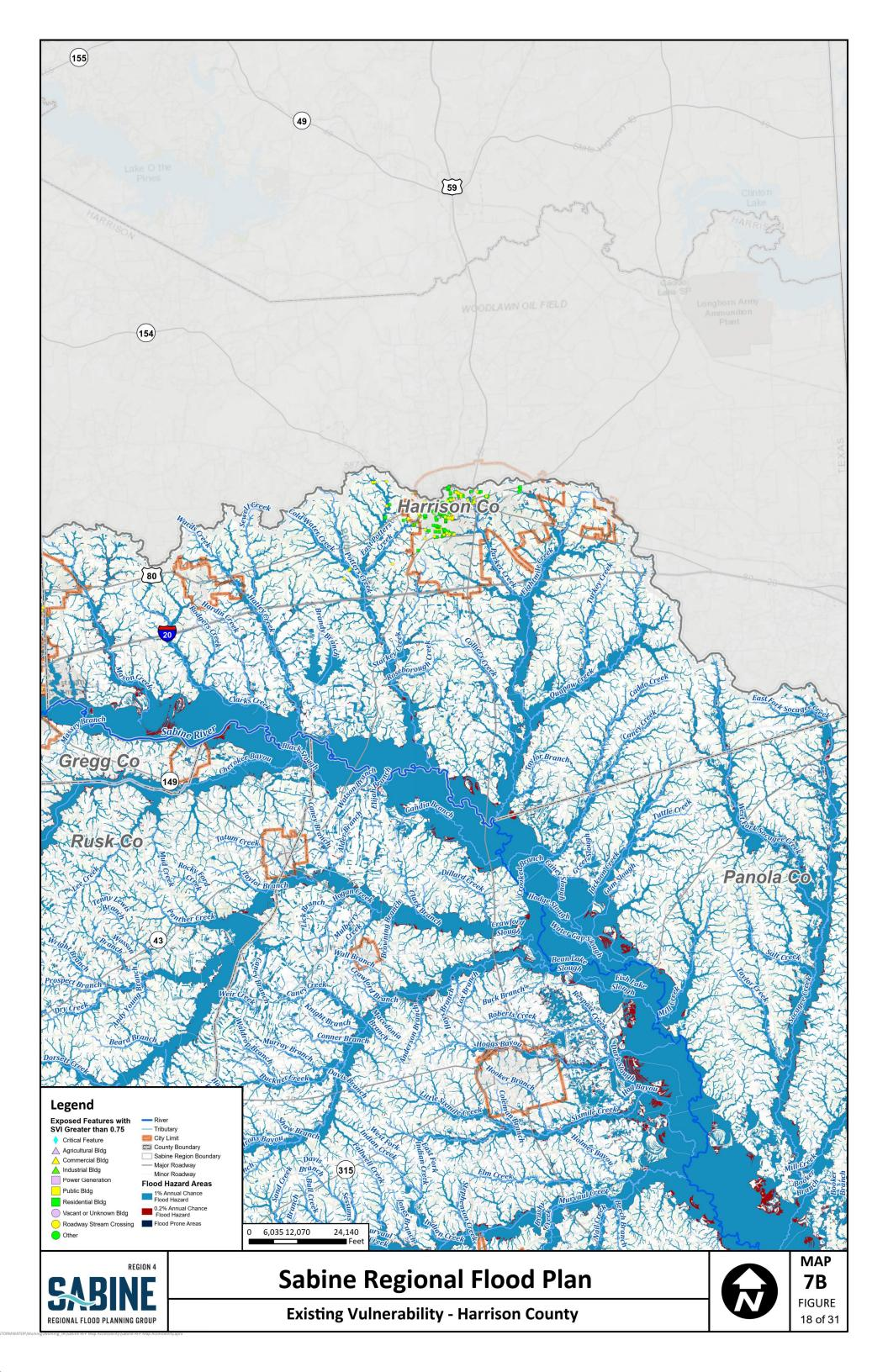


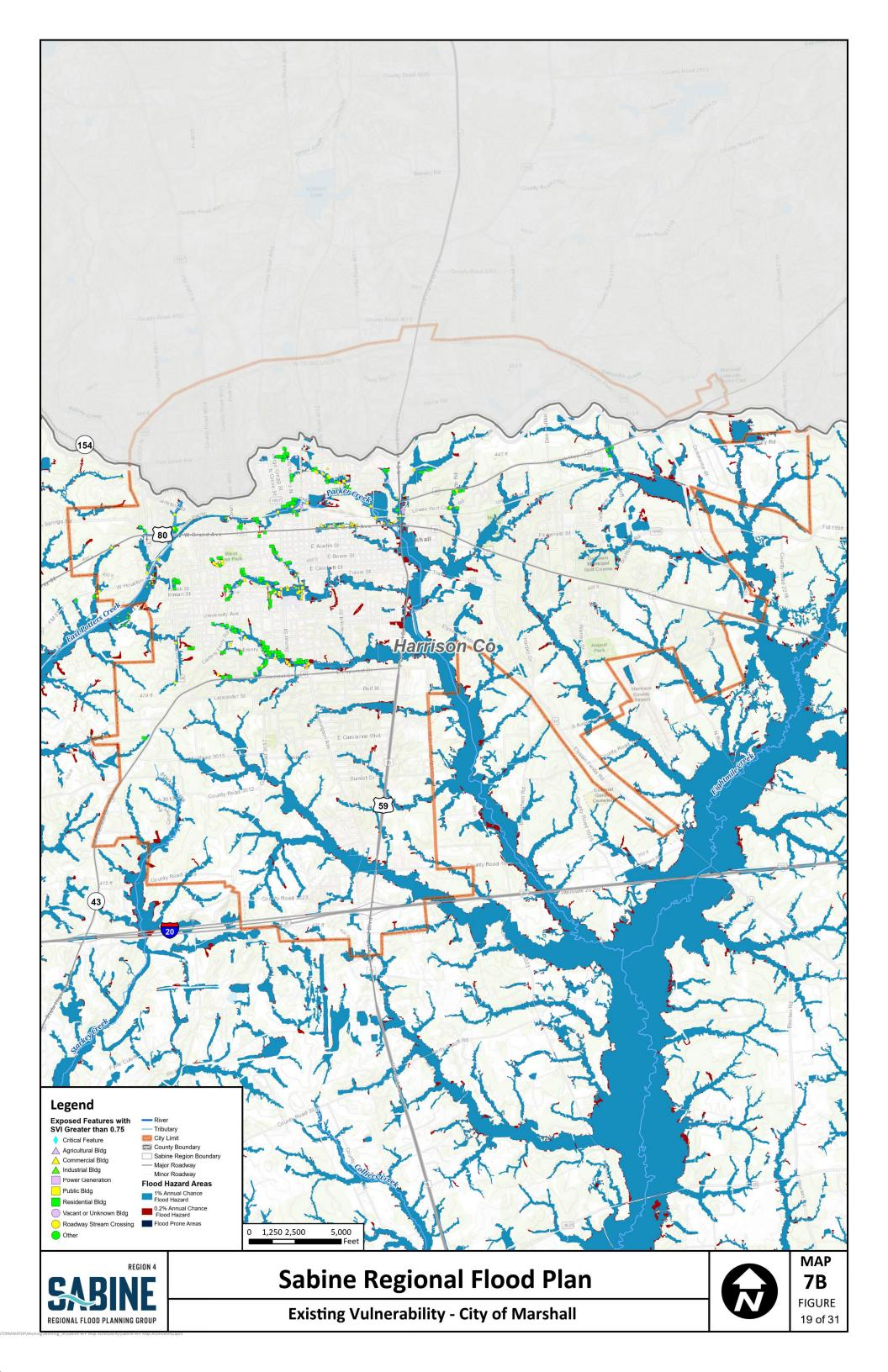
REGIONAL FLOOD PLANNING GROUP

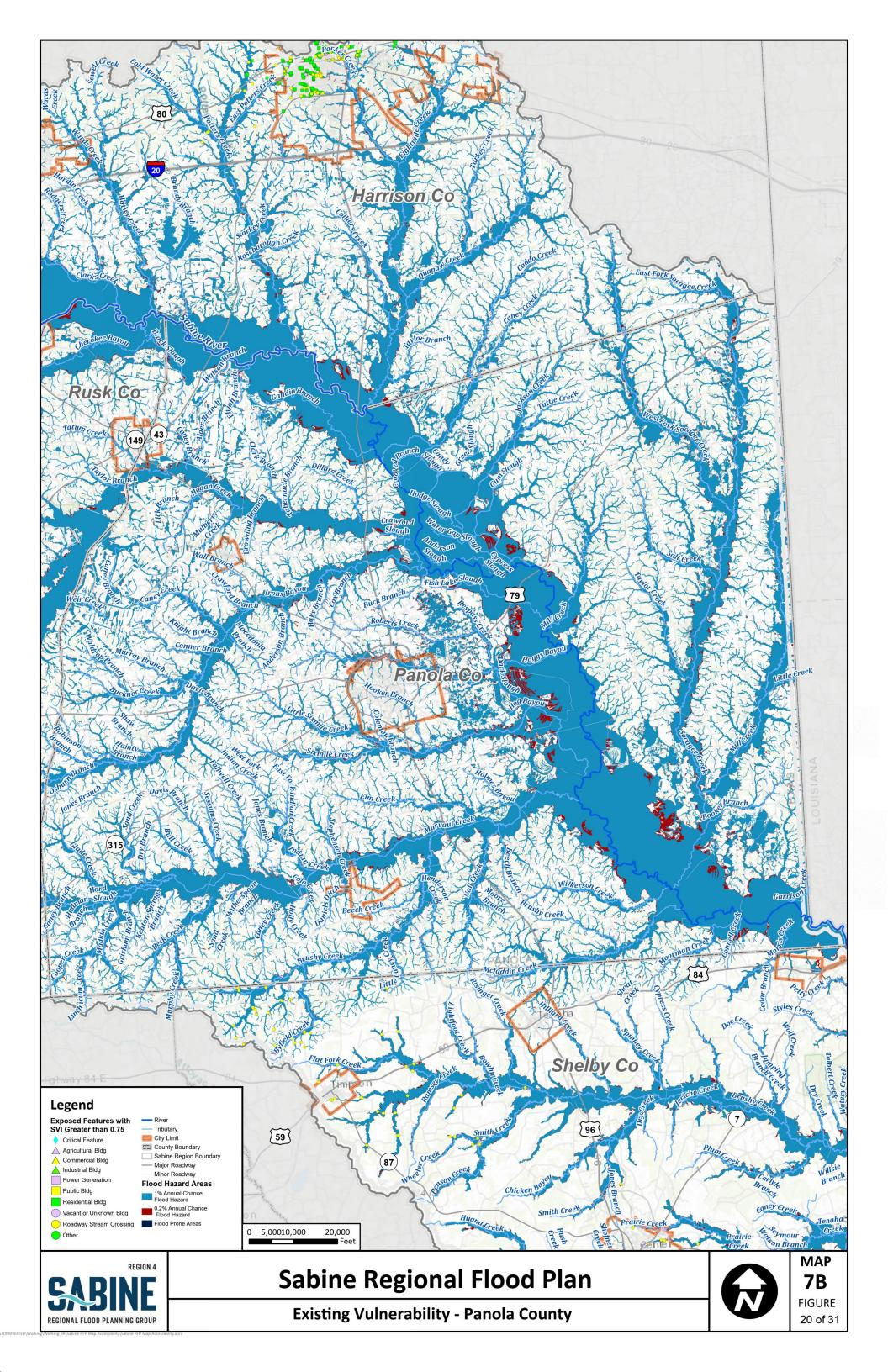


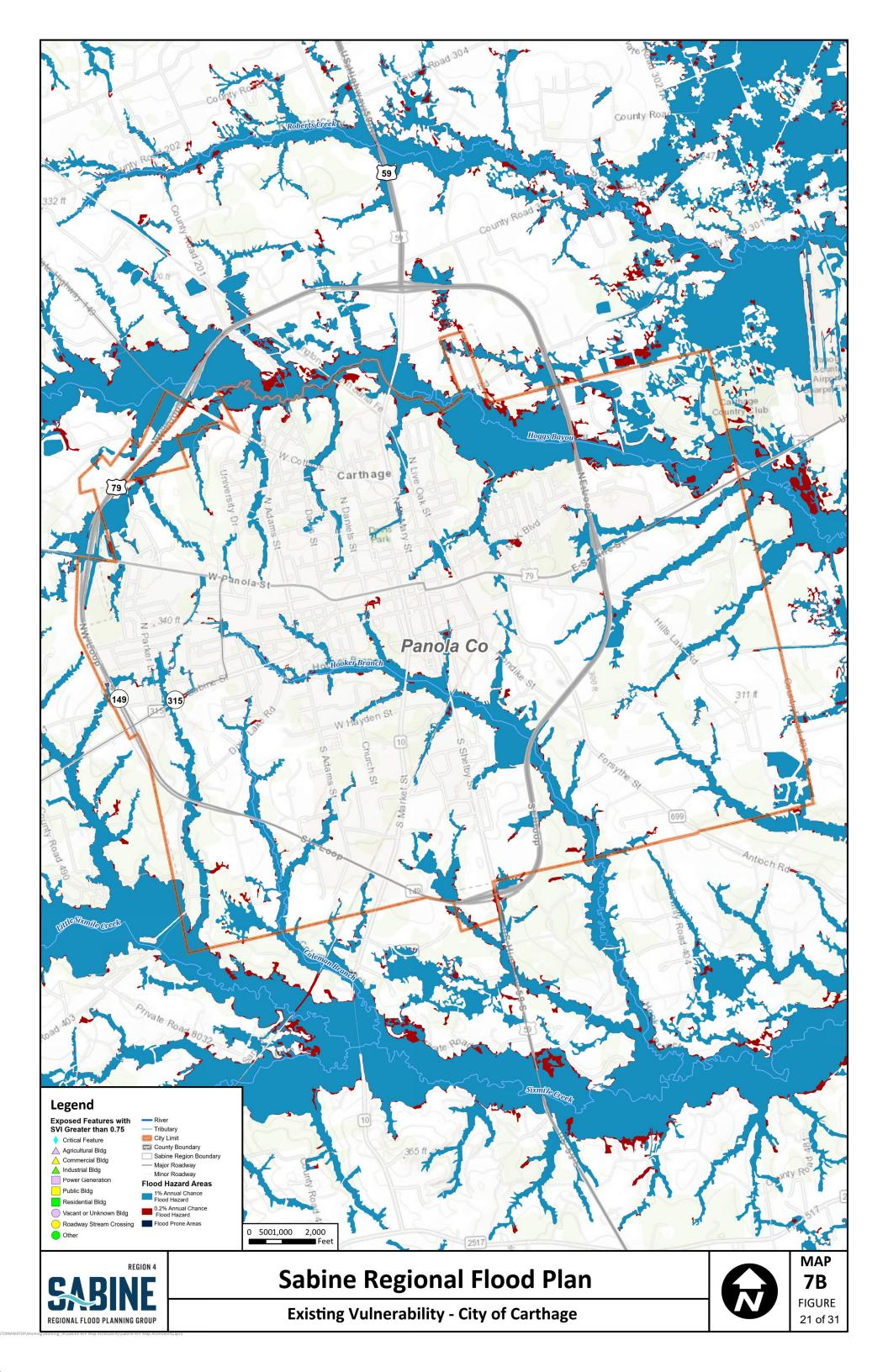
16 of 31

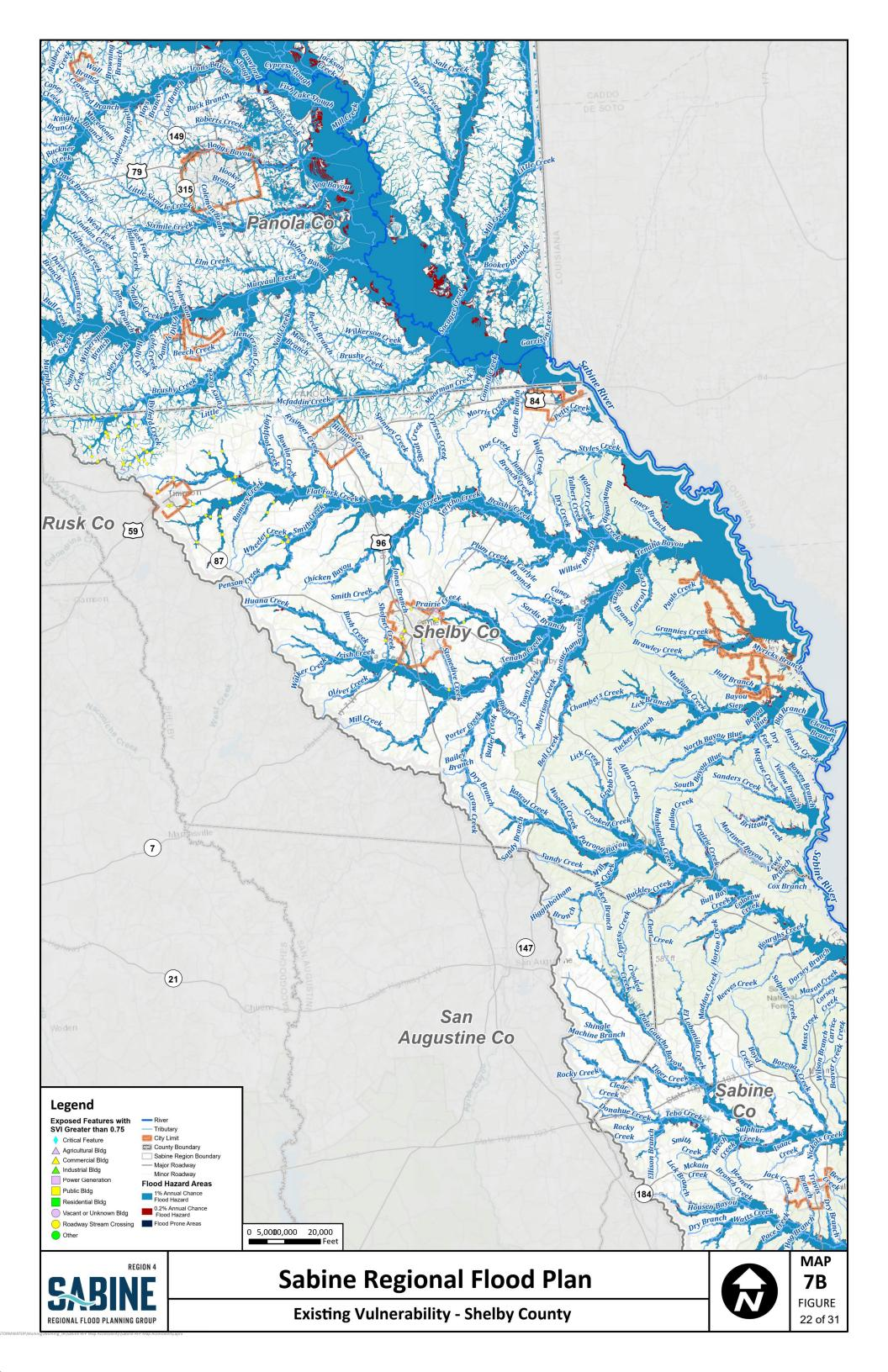


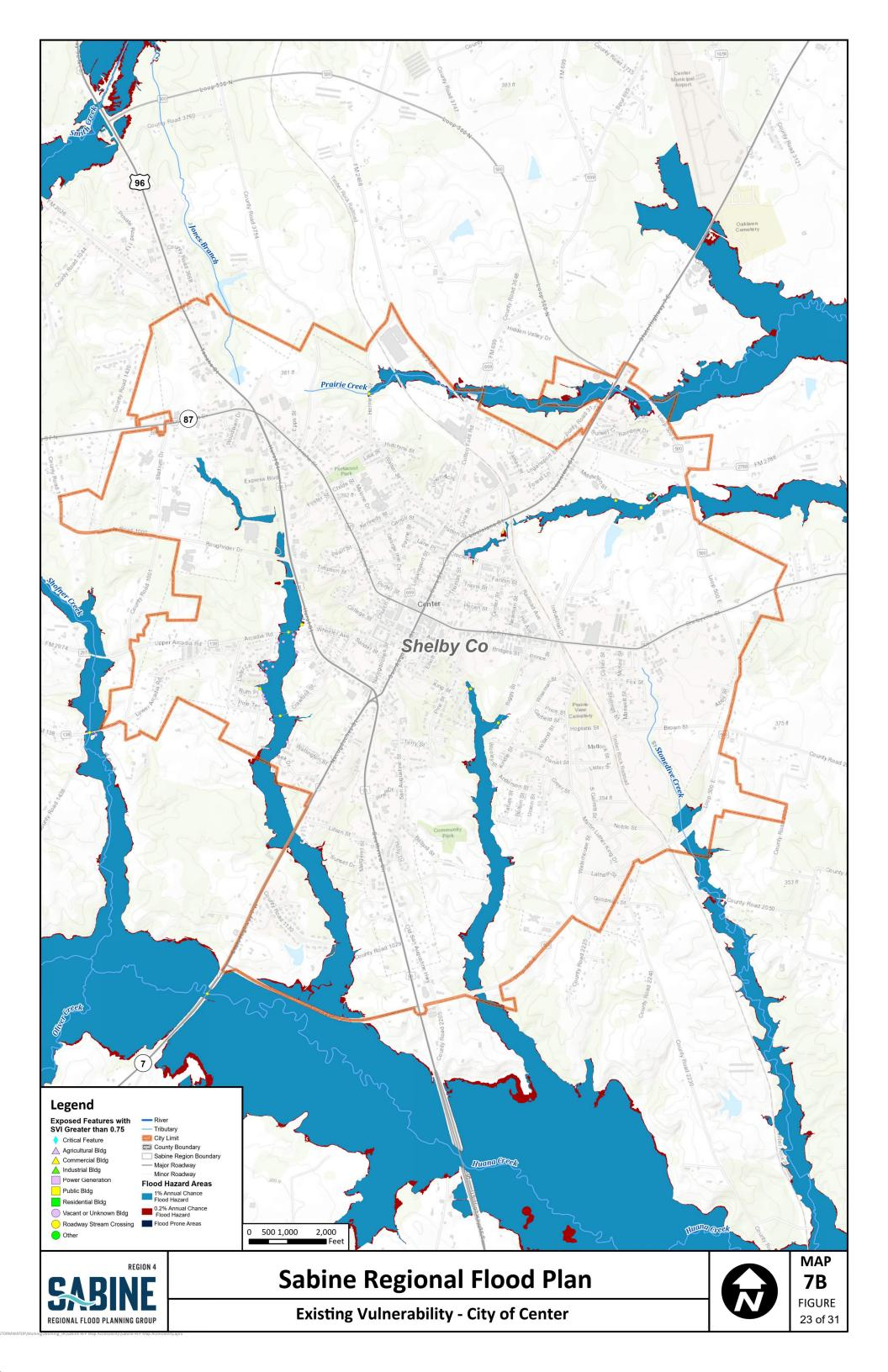


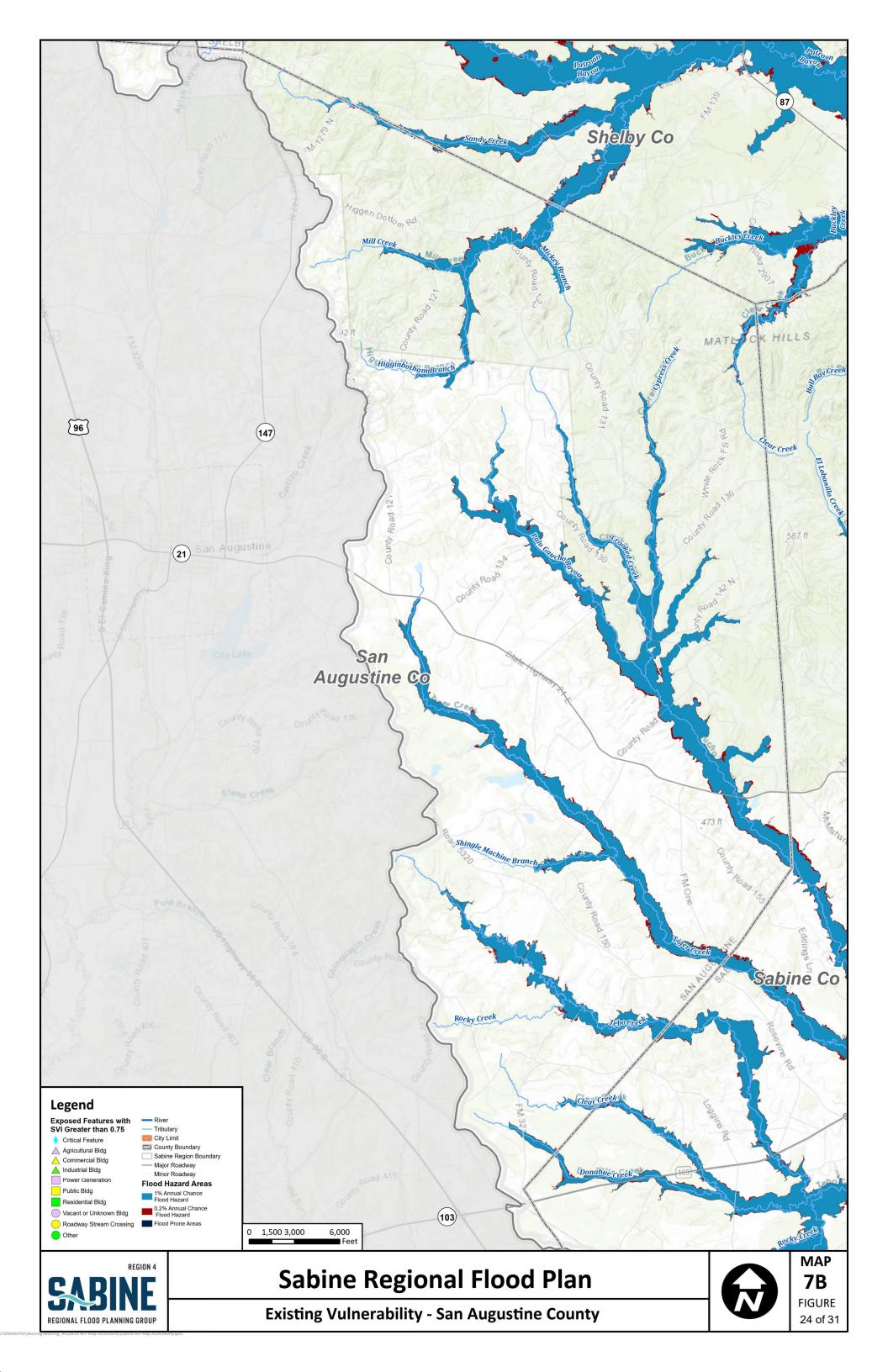


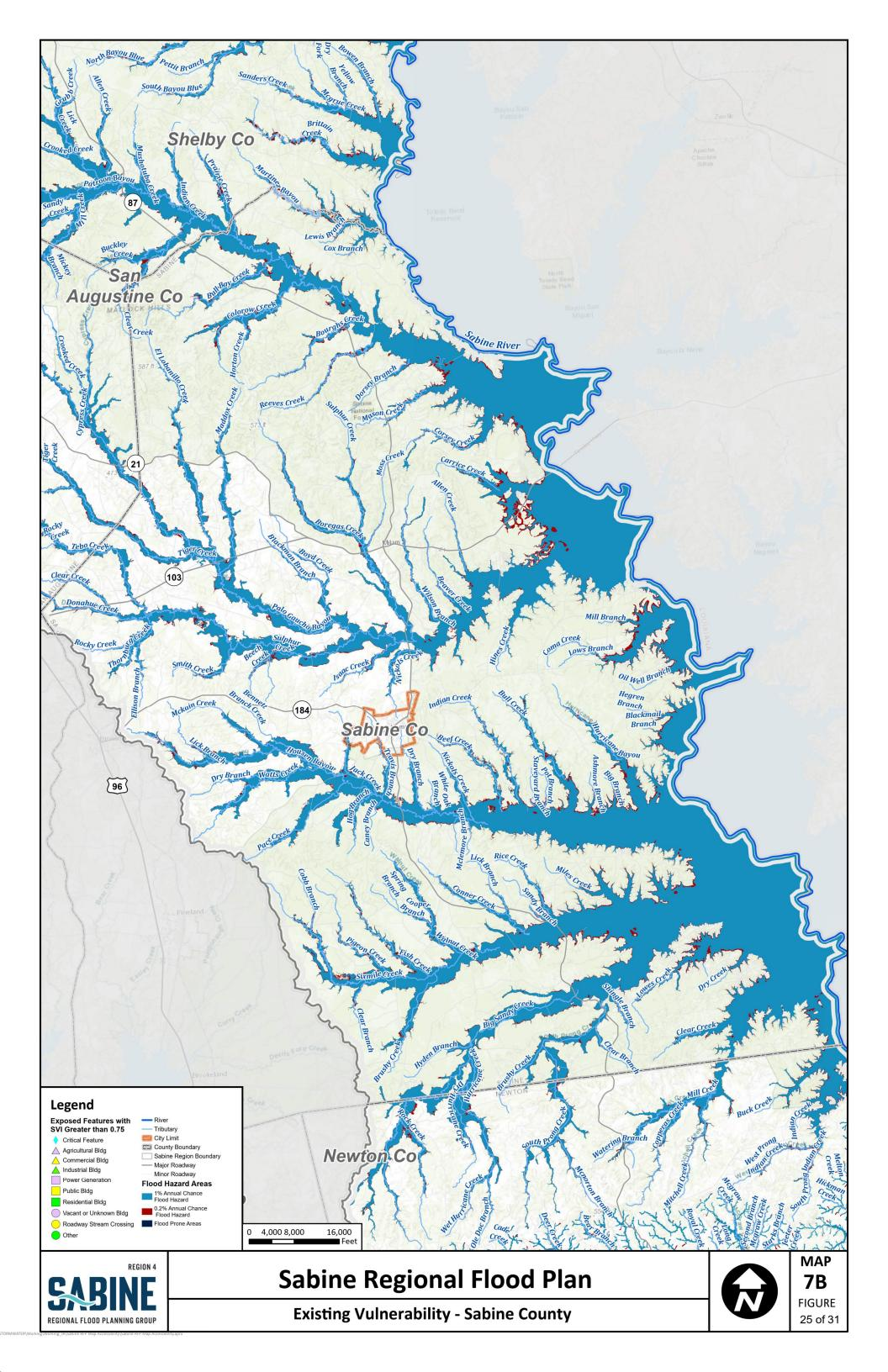


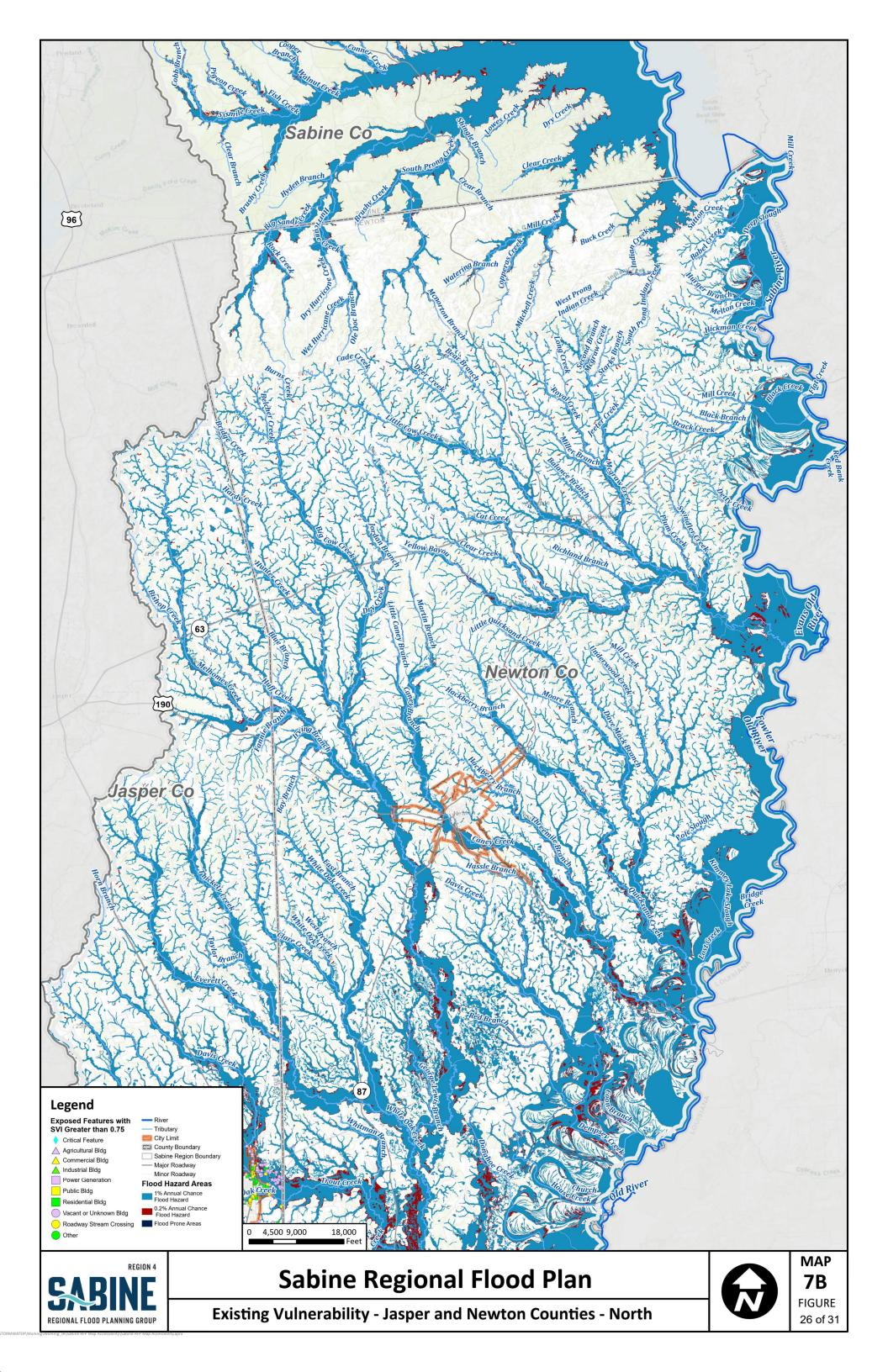


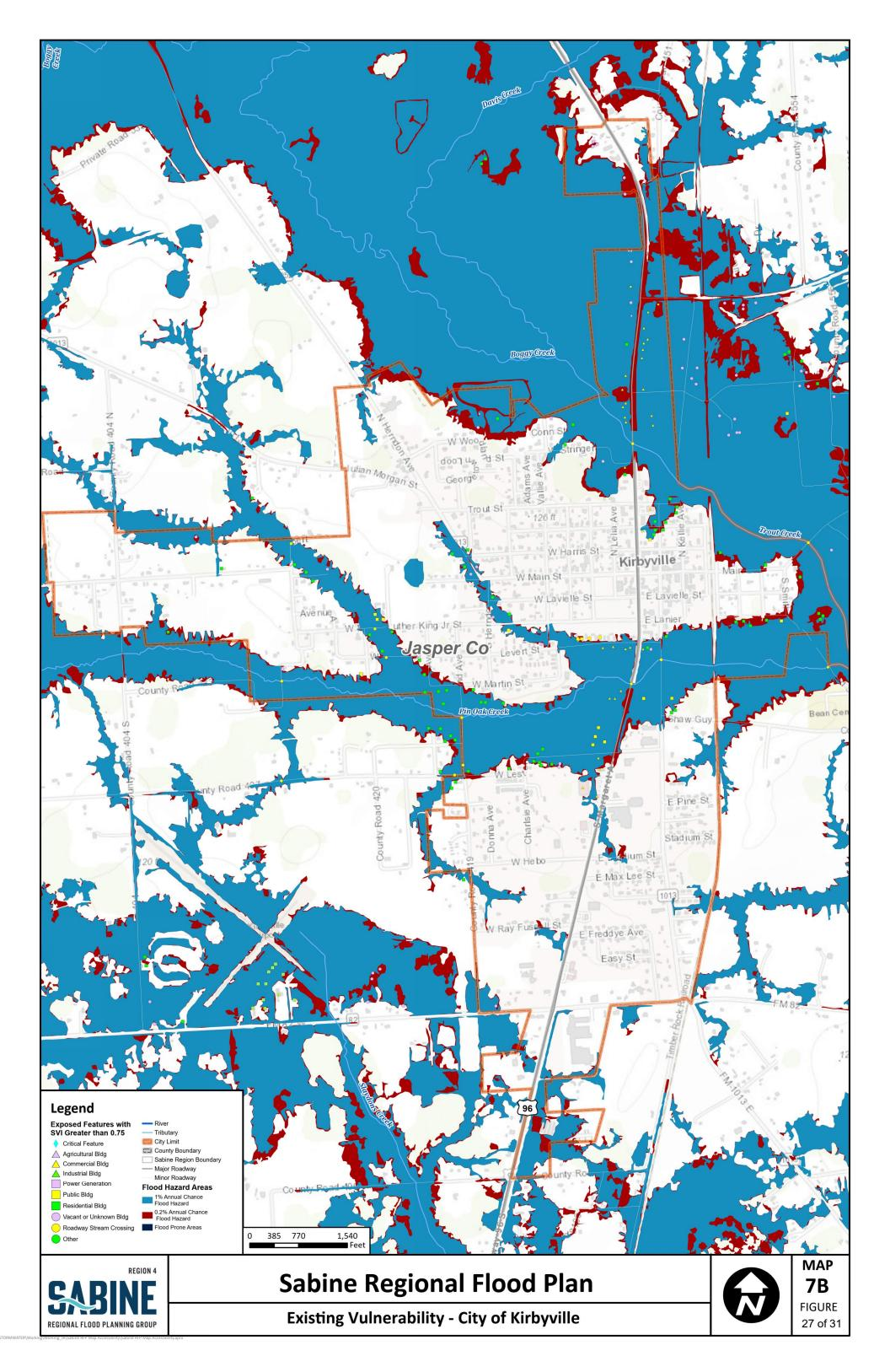


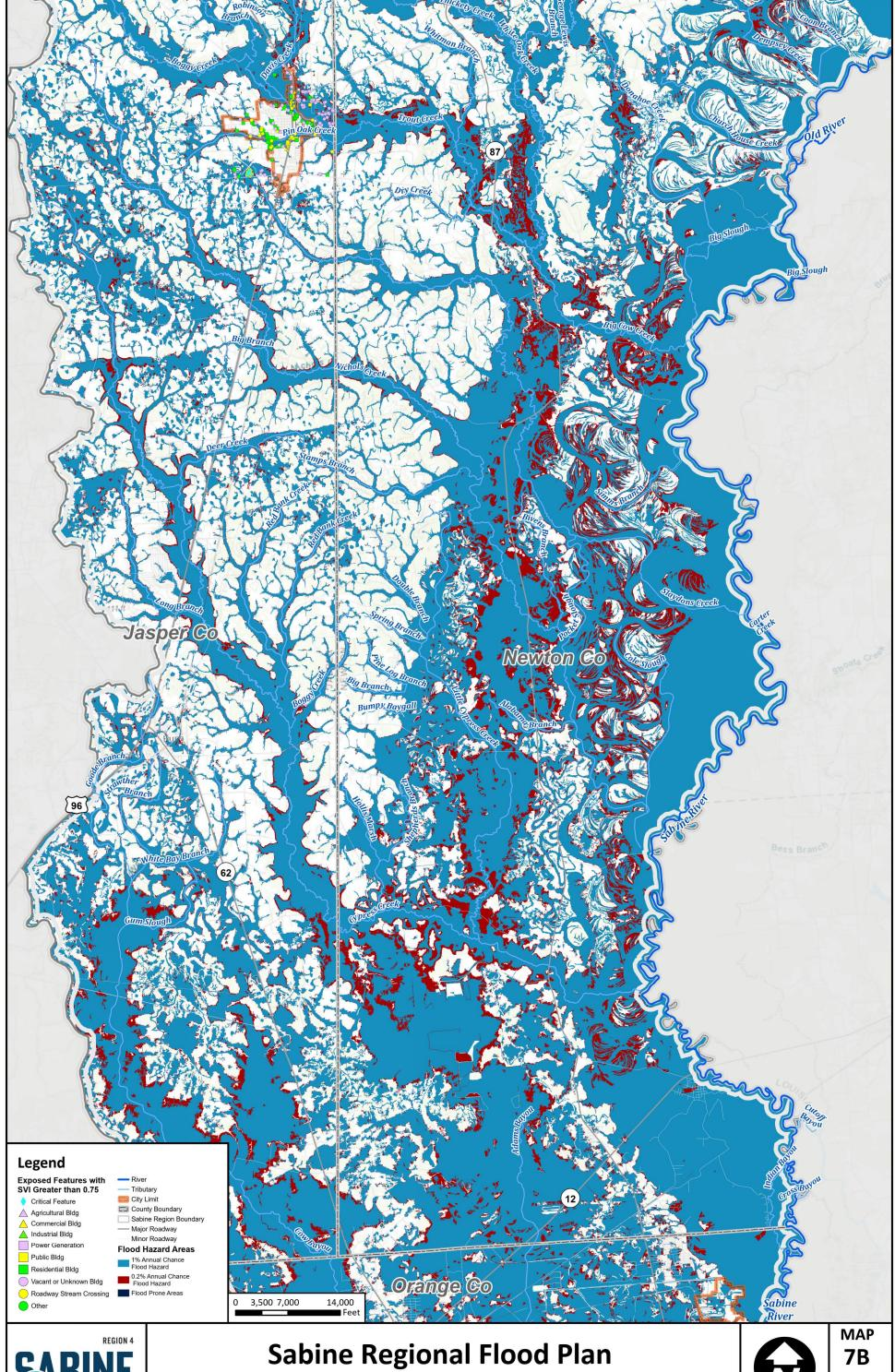






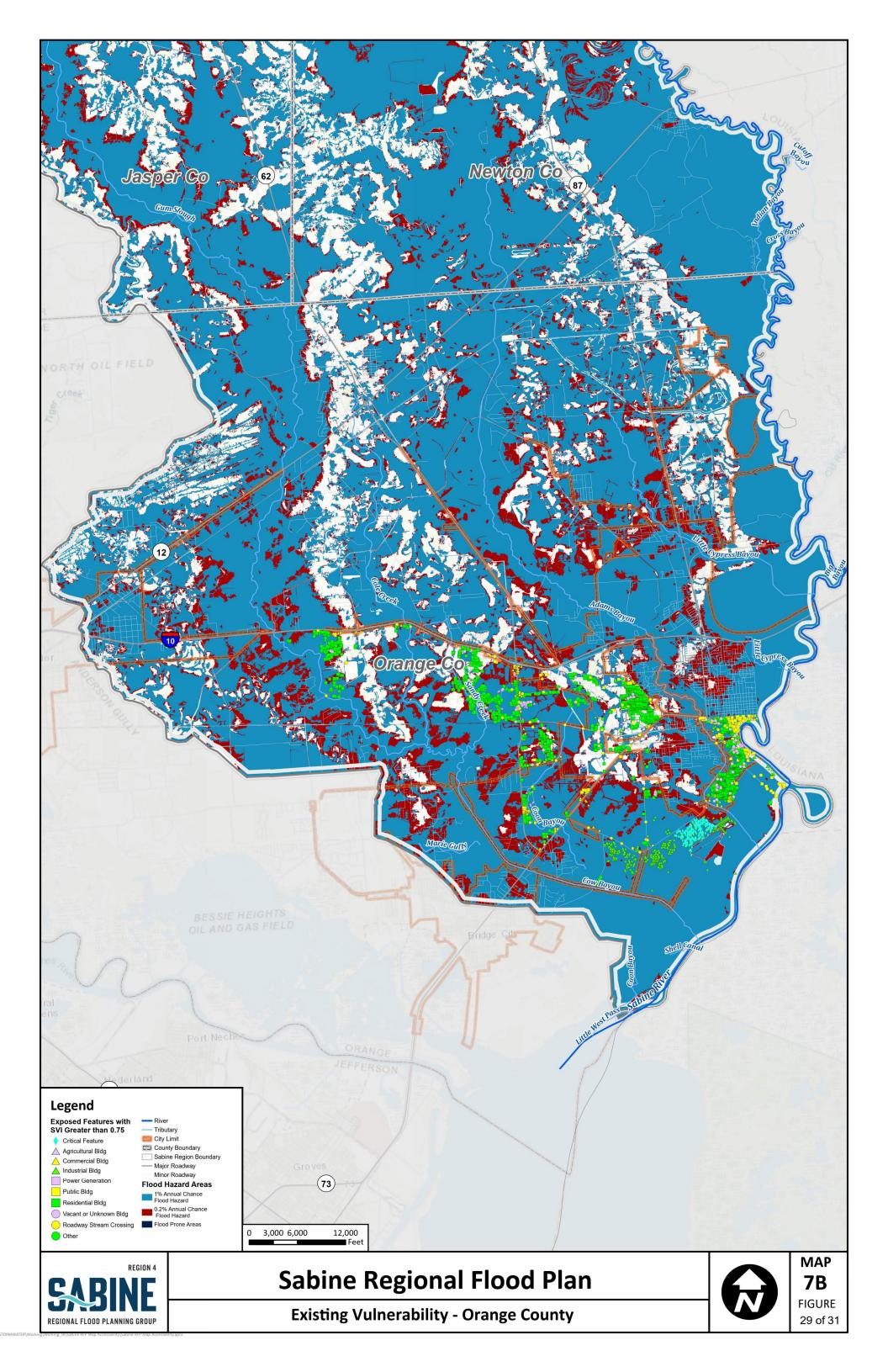


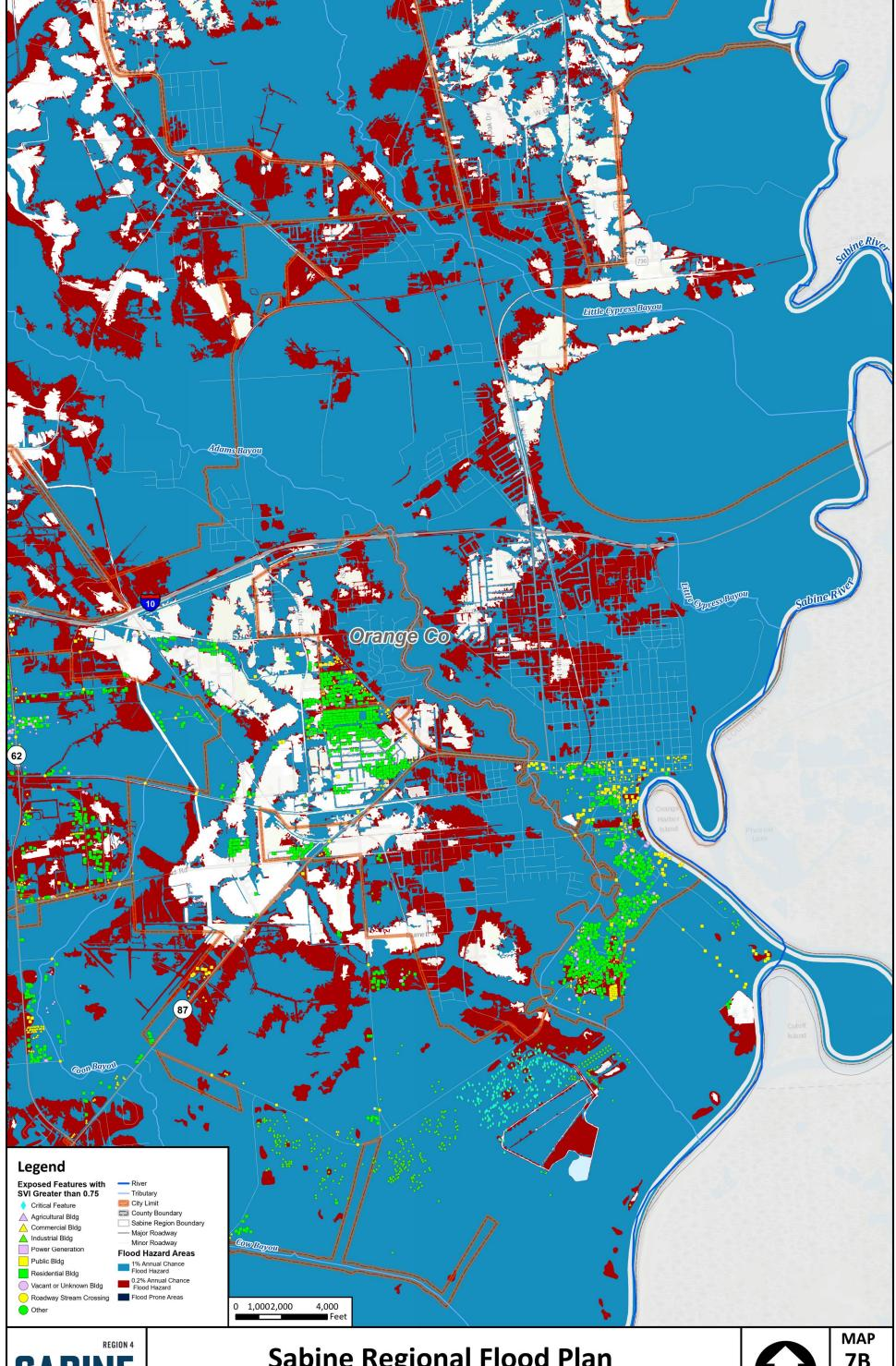














Sabine Regional Flood Plan

Existing Vulnerability - City of Orange



7B FIGURE 30 of 31

